EAST EUSTIS DEVELOPMENT ACREAGE

EUSTIS, FL | LAKE COUNTY

233 ± ACRES TOTAL



The property is currently being used for timber and has an agricultural exemption. It features areas with dramatic elevation changes and contains no wetlands. The property is located outside of the Wekiva River Protection Area.

The property is less than five miles from an exit on the new Wekiva Parkway, which give this property tremendous access to the Orlando area.

There is an opportunity for annexation into the City of Mt. Dora. The new Wekiva Parkway SR 429 extension will revolutionize the area east of Mt. Dora, making it

Acreage: 233 +/- acres Sale Price: \$5,126,000 Price per Acre: \$22,000

County: Lake

Site Address: 20940 Reedy Road, Eustis, FL 32736

Nearest Intersection: SR 44 and SR 44A

Road Frontage:

• 1,320 +/- feet on SR 44

1,975 +/- feet on Thrill Hill Road

Zoning: AG with exemption

FLU: Rural Transition & Rural with opportunity for

annexation into the City of Mt. Dora Uplands/Wetlands: 100% uplands Soils: Predominately Candler Sand Land Cover: Wooded, pine plantation

Current Use: Vacant Land

Potential Use: Timber, agriculture, future development

Income Potential: Timber Taxes: \$1,506.14 (2016)

Parcel IDs:

- 091927000100000300, 041927000300001900
- 091927000200000800, 041927000300001300
- 041927000300001901, 041927000300001301
- 101927000200000400

GPS: 28.852122, -81.609567 (north side of SR 44)

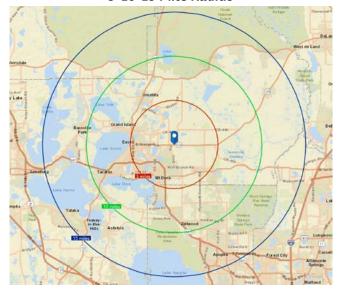
Directions:

- From Eustis, go east on SR 44 for 4.7 miles
- Property will be on the north side of the road

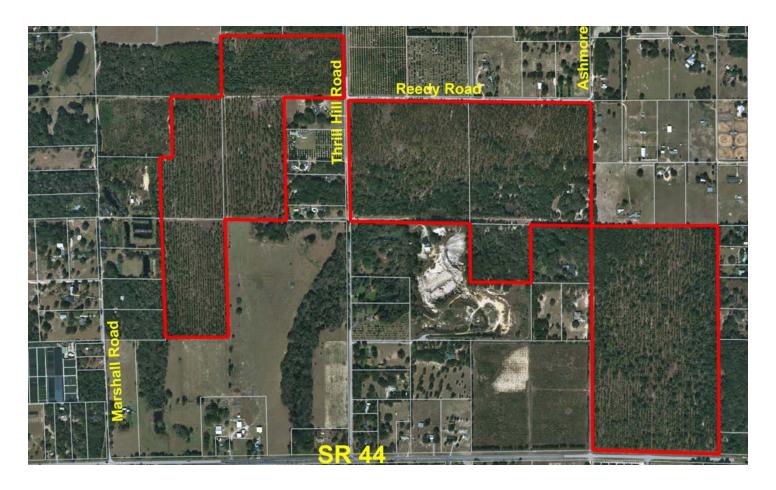
The New Wekiva Parkway SR 429
Extension Gives This Property
Tremendous Access to the Orlando Area!

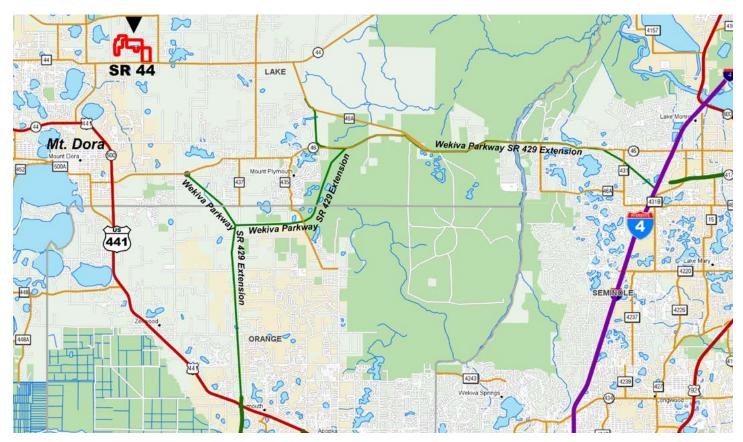


5-10-15 Mile Radius



| 2016 Summary | | | |
|-------------------------------|---------|---------|-----------|
| | 15 min. | 30 Min. | 45 Min. |
| Population | 72033 | 294,748 | 1,449,107 |
| Households | 29303 | 113572 | 557477 |
| Median HH Income | \$48662 | \$51581 | \$50142 |
| Trends: 2016-2021 Annual Rate | | | |
| Population | 1.43% | 1.63% | 1.60% |
| Median HH Income | 2.04% | 2.4% | 2.3% |







233 ± Acres • Development Acreage
The New Wekiva Parkway SR 429 Extension Gives This Property
Tremendous Access to the Orlando Area!

Visit SVNsaunders.com and search for: East Eustis

David Hitchcock, ALC, CCIM, 863.272.7155 | David.Hitchcock@svn.com Clay Taylor, ALC, 863.774.3532 | Clay.Taylor@svn.com



LAKELAND OFFICE: 114 N. Tennessee Ave. 3rd Floor Lakeland, FL 33801 863.648.1528 - Main Office

APE 2018

WARDS

BEST

BROKERAGE



LAKE CITY OFFICE: 356 NW Lake City Avenue Lake City, FL 32055 386.438.5896 ©2019 SVN | Saunders Ralston Dantzler Real Estate. All SVN® Offices Independently Owned and Operated Saunders Ralston Dantzler Real Estate is regarded as an authority on all types of Florida land and conservation easements, transacting over \$2.5 billion in sales since 1996. Offering land, forestry, and conservation easement real estate services through Saunders Ralston Dantzler Real Estate and the Saunders Real Estate Forestry Group, the Saunders team of land professionals offers advisory and transactional services through their home office in Lakeland, FL, the North Florida office in Lake City, FL, and the South Georgia office in Thomasville, GA. We provide services to land and commercial clients through our commercial real estate brokerage, Saunders Ralston Dantzler Real Estate.