

Dahlonega, GA

LAND FOR SALE

Norton Commercial Acreage Group 770.887.0053 jpaitsel@gonorton.com



Dahlonega, GA

#### LAND FOR SALE



#### PROPERTY DESCRIPTION

Norton Commercial & Acreage Group is proud to present this +/- 265 acre tract in Lumpkin and Hall County! At it's peaks the property boasts beautiful views of the North Georgia mountains, and at its valleys you will find over a mile of frontage on the Chestatee River and Lake Lanier! The property is located only 10 minutes from GA-400 and 5 minutes to Highway 60 which leads to Dahlonega or Gainesville. It is currently zoned "Ag Residential" and "Vacation-Cottages" in Hall County, and it is within the "Residential Growth" area of Lumpkin County.

#### OFFERING SUMMARY

Sale Price:	\$5,000,000
Acreage:	265.5 Acres
	Lumpkin County (084 174, 084 012)
APN:	

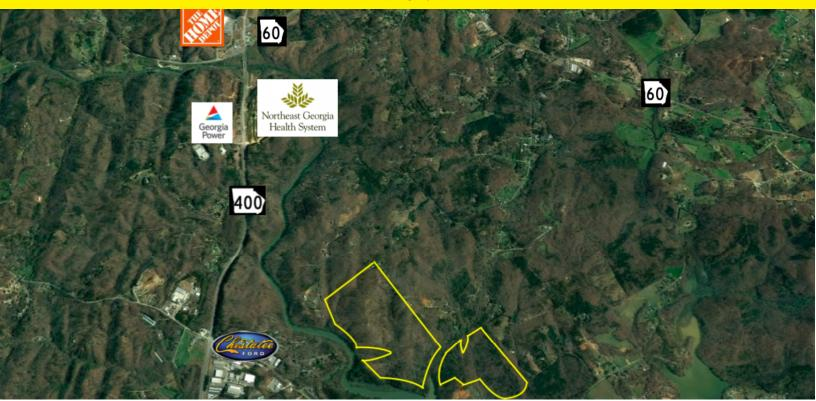
Hall County (11153 000003, 11136 000001A)

DEMOGRAPHICS	1 MILE	5 MILES	10 MILES
Total Households	207	6,150	24,398
Total Population	587	16,952	66,686
Average HH Income	\$57,263	\$67,195	\$70,597



# Lumpkin/Hall County Tract Address Not Disclosed, Dahlonega, GA

#### LAND FOR SALE



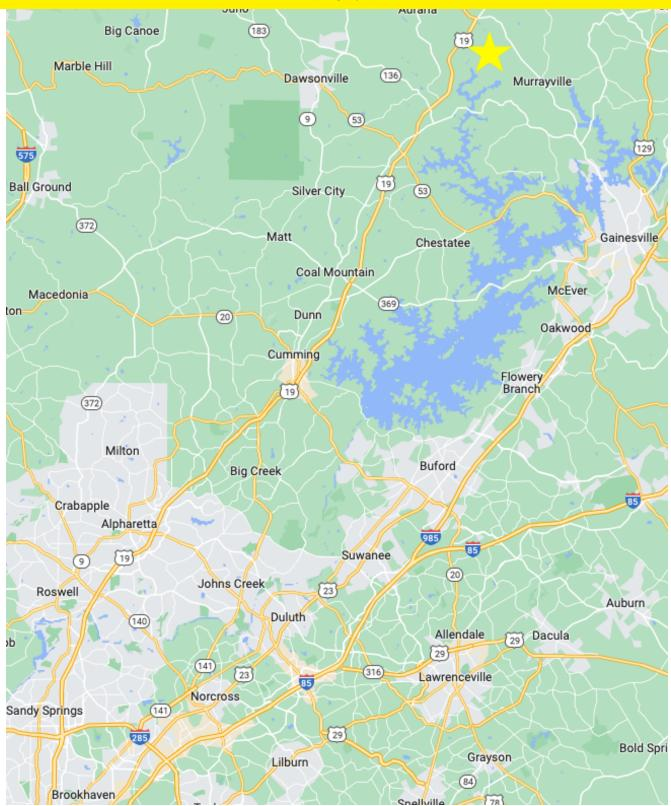






Dahlonega, GA

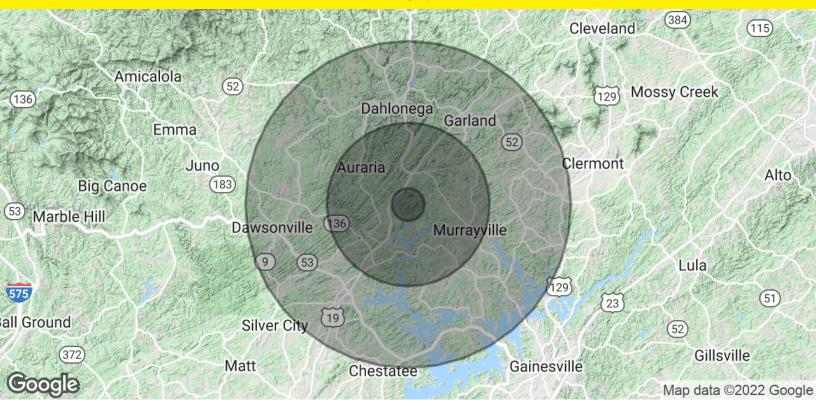
#### LAND FOR SALE





Dahlonega, GA

#### LAND FOR SALE



POPULATION	1 MILE	5 MILES	10 MILES
Total Population	587	16,952	66,686
Average Age	33.7	35.8	37.1
Average Age (Male)	31.7	34.7	36.1
Average Age (Female)	35.0	36.7	37.7
HOUSEHOLDS & INCOME	1 MILE	5 MILES	10 MILES
Total Households	207	6,150	24,398
# of Persons per HH	2.8	2.8	2.7
Average HH Income	\$57,263	\$67,195	\$70,597
Average House Value	\$217,595	\$251,811	\$252,686

<sup>\*</sup> Demographic data derived from 2010 US Census

