State of Texas

County of Parker

Whereas, Marjon Holdings, LLC, being the sole owner of a certain 20.168 surface acres tract of land out of the J. H. CARR SURVEY, ABSTRACT No. 2764, Parker County, Texas; being a portion of that certain tract conveyed to Marjon Holdings, LLC, in Tract 2, Doc.#201818935, Real Property Records, Parker County, Texas; and being further described by metes and bounds as follows:

The following Bearings and Distances derived from GNSS observations performed by Texas Surveying, Inc. and reflect N.A.D. 1983, Texas State Plane Coordinate System, North Central Zone 4202 (GRID).

BEGINNING at a found 1/2" iron rod, for the northeast corner of that certain tract conveyed to Cooper, in V. 1839, P. 1821, R.P.R.P.C.T., for the southeast and beginning corner of this tract. WHENCE the southeast corner of the T&P RR COMPANY SURVEY, ABSTRACT 1455, is called to bear N 69°05'56" E 1591.28 feet and a found 1/2" capped iron rod for the southernmost southwest corner of said Tract 2, Doc.#201818935, bears S 00°04'06" W 1775.70 feet.

THENCE N 89°56'00" W 1538.38 feet, with the north line of said V. 1839. P. 1821 to a found 1/2" iron rod in Lamkin Road (Paved Surface), for the southernmost southwest corner of said Tract 2, Doc.#201818935 and southwest

THENCE N $00^{\circ}01'14''$ E 566.17 feet, within said Lamkin Road, to a found 1/2'' capped iron rod, for the northwest corner of said Tract 2, Doc.#201818935 and this tract.

THENCE N88°46'20" E 385.11 feet, to a set 1/2" iron rod with plastic cap stamped "Texas Surveying Inc." at the southwest corner of that certain tract conveyed to Driver in Doc.#201515729, R.P.R.P.C.T., for a corner of this

THENCE S 89°57'42" E 1539.07 feet, to a found 1/2" iron rod in the south line of said Driver tract, for the northeast

THENCE S 00°05'26" W 566.93 feet, over and across said Tract 2, Doc.#201818935, to the POINT OF BEGINNING. describing 20.163 grid acres for a total of 20.168 surface acres using the Texas Department of Transportation Surface Adjustment Factor of 1.00012

Surveyor's Certificate

Know All Men By These Presents:

That I, Kyle Rucker, do hereby certify that I prepared this plat from an actual and accurate survey of the land and that the corner monuments shown thereon as "set" were properly placed under my personal supervision.

Preliminary, this document shall not be recorded for any purpose and shall not be used or viewed or relied upon as a final survey document.

Kyle Rucker, Registered Professional Land Surveyor No. 6444 Texas Surveying, Inc. - Weatherford Branch 104 S. Walnut Street, Weatherford, Texas 76086 Weatherford@txsurveying.com - 817-594-0400 Field Date: February 10, 2022 - W2201042-P1

1) Currently this tract appears to be located within one or more of the following areas:

Other Areas of Flood Hazard. Zone "X" - Areas of minimal flood hazard

According to the F.I.R.M. Community Panel Map No. 48367C0100F, dated April 5, 2019. For up to date flood hazard information always visit the official F.E.M.A. website at FEMA.gov.

2) All corners are set 1/2" iron rod with plastic cap stamped "TEXAS SURVEYING INC" - unless

3) Bearings, Distances, and/or Areas derived from GNSS observations and reflect N.A.D. 1983. Texas State Plane Coordinate System, North Central Zone 4202 (GRID).

4) Water is to be provided by private water wells and sanitary sewer is to be provided by on-site

State of Texas

5) Underground utilities were not located during this survey. Call 811 and/or utility providers before excavation or construction.

6) Deed Restrictions to be imposed upon all lots of Drover's Camp. Before construction please consult all applicable governing entities regarding rules & regulations, that may affect construction on this property. (i.e. deed restrictions, architectural control committee, municipal

7) Special Notice: Selling a portion of this Addition by metes and bounds is a violation of County Ordinance and State Land Code, and is subject to fines and withholding of utilities and building

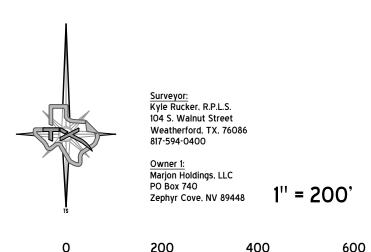
8) No abstract of title or title commitment was provided to this surveyor. record research done by this surveyor was made only for the purpose of determining the boundary of this property and of the adjoining parcels. record documents other than those shown on this survey may exist and encumber this property.

9) This plat represents property which has been platted without a groundwater certification as prescribed in the Texas Local Government Code, Section 232.0032. Buyer is advised to question

10) No portion of this tract lies within the extra territorial jurisdiction of any city or town.


11) Location of the 40' gas pipeline easement, recorded in Volume 585, Page 381, Real Property Records, Parker County, Texas (as shown), is approximate and based upon pipeline markers found and measured in the field.

12) The 30' Private Ingress/Egress Easement is intended for the sole use of Drover's Camp property owners. The 40' Gas Pipeline Easement and 20' Electrical Distribution Easement are intended for use by the respective utility providers.



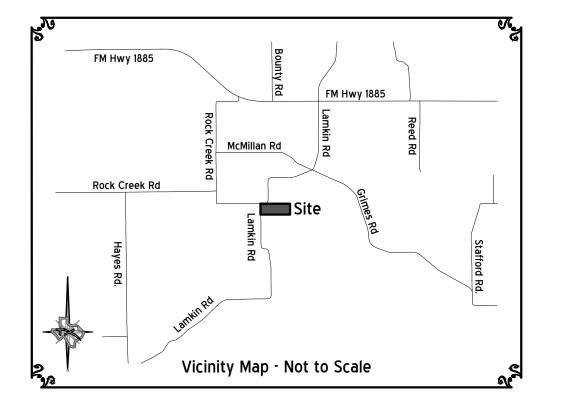
Iron Rod Driver 0.719 Acre V. 2767, P. 1707 Doc.#201515729 Proposed **ROW Dedication** Power Pole Lamkin Road Stake Fd. 1/2" N 88°46'20" E 385.11' S 89°32'21" E 1154.09' Approximate Survey Line Iron Rod Fd. 1/2" Power Pole 495.11' Capped Iron Rod Proposed Power Pole Ingress/Egress Easemen Stake Lot 1 6.483 Acre 44.476 Acres Davis Remainder of Lot 3 V. 1494, P. 1812 Lot 2 Tract 1 6.460 Acre 6.501 Acre Doc.#201818935 Described in V. 485, P. 35 506.38' Fd. 1/2" Fd. 1/2" Iron Rod N 89°56'00" W 1538.38' P.O.B. Cooper V. 1839, P. 1821 Fd. 1/2" Capped

Fd. 1/2"



Approved by the Commissioners' Court of Parker County, Texas, this the ____ day of ______, 2022.

Plat Cabinet _____ Slide _____



	CURVE	RADIUS	ARC	CHORD	CHORD
	C1	194.82'	126.96'	N 18°41'25" E	124.73'
Ī	C2	99.59'	91.78'	N 63°45'36" E	88.56'
	C3	574.98'	151.72'	N 82°36'03" E	151.28'

CURVE	RADIUS	ARC	CHORD	CHORD
E1	100.00'	108.95'	S 56°05'12" E	103.64'
E3	60.00'	286.28'	S 46°33'41" W	82.32'
E4	25.00'	40.74	N 43°26'09" W	36.38'
E7	130.00'	155.31'	N 53°25'20" W	146.23'

LINE	BEARING	DISTANCE	
E2	N 89°52'41" E	700.00'	
E5	S 89°52'41" W	615.84'	
E7	N 88°46'22" E	32.05'	

Now, Therefore, Know All Men By These Presents:

That _____ acting herein by and through its duly authorized officer(s), do(es) hereby adopt this plat designating the herein above described property as Lots 1-3, Drover's Camp, an addition in Parker County, Texas: and do(es) hereby dedicate to the public's use the streets, rights of way, and other public improvements intended for public use shown

This plat approved subject to all platting ordinances, rules, regulations and resolutions of Parker County, Texas.

Witness, my hand, this the ______day of ______. 2022.

State of Texas

Iron Rod

Moore

V. 2875, P. 1364

County of _____

Before me, the undersigned authority, a notary public in and for the State of Texas, on this day personally appeared ______, known to me to be the person whose name is subscribed to the above and foregoing instrument, and acknowledged to me that he/she executed the same for the purpose and considerations therein expressed, on behalf of said entities and in the capacities stated.

given under my hand and seal of office on this the _____ day of ______, 2022.

Notary Public in and for the State of Texas

Minor Plat **Lots 1-3 DROVER'S CAMP**

an Addition in Parker County, Texas

Being a 20.168 surface acres tract of land out of the J. H. CARR SURVEY, ABSTRACT No. 2764, Parker County, Texas

April 2022



