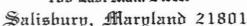


Micomico County Health Department

Environmental Health







MARY PHIPPS-DICKERSON, DIRECTOR

SCANNED

November 17, 2005

Ron Davis 33824 Laws Road Parsonsburg, Maryland 21849

Re: Land Evaluation Application # 5960

Location: Timmons Road

County Tax Map: 51 Parcel 23

G.P.R. Mgmt. Area: B1

Dear Mr. Davis:

You applied for a land evaluation on the above noted property. This evaluation was conducted according to Code of Maryland Regulations 26.04.02 and 26.04.03. The site evaluated has been approved for an on-site sewage disposal system and water supply for a single family dwelling with the following indicated conditions:

- Sand mound disposal only.
- Lift pump required.

Lot Size: 1 acre

The property is in the G.P.R. Management Area requiring the indicated well conditions:

• Area B1, Grout through disposal stratum and 5' into confining layer (minimum well depth of 70' unless variance approved).

Comments: The site is limited to 450 gallons per day flow rate for a 3 bedroom home.

Alteration of the approved sewage area may void approvals.

This approval does not absolve the property owner from complying with other state and /or local regulations governing use of the land. If this approval is not acted upon within two (2) years, the property will be subject to re-evaluation. If you have any questions about this approval, please contact me at the above number.

Sincerely,

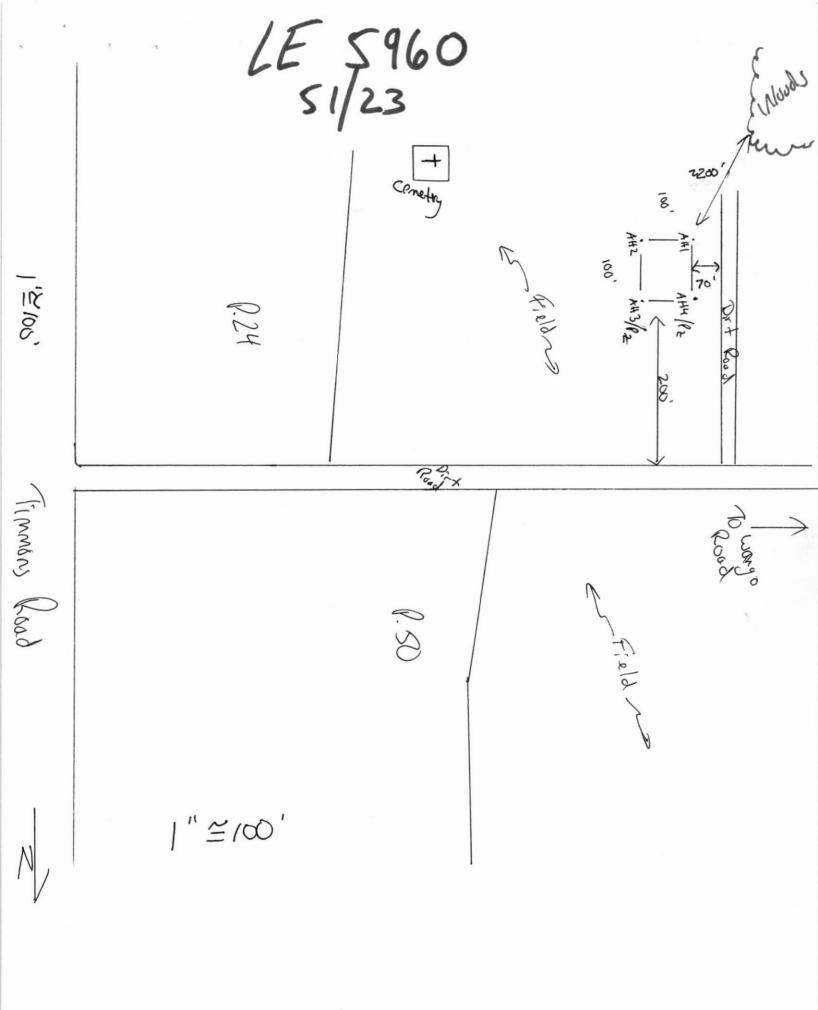
Mary Phipps-Dickerson, R.S., Director

Mary Phipps Dickerson


Environmental Health Division

MPD: lg

AFFIRMATIVE ACTION AND EQUAL OPPORTUNITY EMPLOYER AND PROVIDER



LE 5960 Dict Road

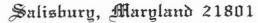




Micomico County Health Department

Environmental Health

108 East Main Street





410-546-4446

JUDITH SENSENBRENNER, M.D., M.P.H. HEALTH OFFICER

MARY PHIPPS-DICKERSON, DIRECTOR
ENVIRONMENTAL HEALTH

Worksheet for passed land evaluations

Name Kon Davis
Address 334324 Cars Rd
City Persons lang no 21449
Re: Land Evaluation Application #
Location: Timmon Rd
County Tax Map: St Parcel 23
G.P.R. Mgmt. Area: (3)
Dear M. Dun:
You applied for a land evaluation on the above noted property. This evaluation was conducted according to Code of Maryland Regulations 26.04.02 and 26.04.03. The site evaluated has been approved for an on-site sewage disposal system and water supply for a single family dwelling with the following indicated conditions:
A conventional sewage disposal system with septic tank and drainfield. Sewage trench depth
minute percolation rate.
Lift pump may be required.
➤ Sand mound disposal only. Lift pump required.
An alternative sewage disposal system.
Submit approvable plat with location of sewage reserve area and well.
Minimum Lot Size: Ace
The property is in the G.P.R. Management Area requiring the indicated well conditions:
Area A, Grout to well screen (min. well depth of 70' unless variance approved).
Area B1, Grout through disposal stratum and 5' into confining layer (min. well depth of 70' unless variance
approved).
Area B2, confined aquifer well grouted through disposal stratum and 5' into lower confining layer.
Alteration of the approved sewage area may void approvals.
Comments: 60 god Limited 50 god Lini (3 bedroom)
This approval does not absolve the property owner from complying with other state and /or local regulations
governing use of the land. If this approval is not acted upon within two (2) years, the property will be subject to
re-evaluation. If you have any questions about this approval, please contact me at the above number.

Sincerely,

AFFIRMATIVE ACTION AND EQUAL OPPORTUNITY EMPLOYER AND PROVIDER

Depth 20" @ AH1	Start (7") 2:15:00	1st Inch (6") 2:58:00	<u>∆ Time</u> 0:43:00	2nd Inch (5")	∆ Time *	<u>∆</u> % *	FAIL
Depth 18" IT @ AH1	Start (7") 11:03:00	1st Inch (6") 11:50:00 12:43:00 13:44:00	Δ Time 0:47:00 ~ ~	2nd Inch (5") 12:38:00 13:35:00 14:36:00	Δ Time 0:48:00 0:52:00 0:52:00	Δ % 2% 8% 0%	= 52mpi
Depth 18" IT @ AH3	Start (7") 9:51:00	1st Inch (6") 10:46:00 11:40:00 12:38:00	Δ Time 0:55:00 ~ ~	2nd Inch (5") 11:39:00 12:31:00 13:30:00	<u>Δ Time</u> 0:53:00 0:51:00 0:52:00	Δ % 4% 4% 2%	= 52mpi

2 sondfill sondmound

LE#	5960	

Site:	<u>AH1</u>		*	
Name:	<u>Davis</u>			
Locatio	on: <u>Timmons</u>	s Road	R.	
Soil Ty	pe WsA	_		
Soil P	rofile		Date _	2/15/05
12-22 22-46	Dark brown fine sa Brown fine sa Yellow fine sa	andy clay andy loa	y loam, 2 m	2" ribbon
Water	Table Rea	dinas		
Date		Readi	ng	
2	_			
-				
7				

Tax Map _51 Parcel _23 GPR Zone: B1 Parcel of Record: N

Test @ 20"

LE#	5960	

Site: AH2	
Name: Davis	
Location: Timmon	s Road
Soil Type WsA	_
Soil Profile	Date2/15/05
26-41 Brown fine s	andy clay loam, 2" ribbon andy loam andy clay loam, 2" ribbon
Water Table Rea	adings Reading
	300

Tax Map 51 Parcel 23 GPR Zone: B1

Parcel of Record: N

Test @ 20"-24"

Site:	AH3
DICC.	1 11 10

Name: Davis

Location: Timmons Road

Soil Type WsA

Soil Profile

Date 2/15/05

- 0-12 Dark brown fine sandy loam
- 12-28 Brown fine sandy clay loam, 2" ribbon
- 28-40 Brown fine sandy loam
- 40-65 Brown fine sandy clay loam, 2" ribbon

2" Pz

Water Table Readings

Date 2/18/05 2/24/05 3/3/06 3/11/06 4/1/05	Reading 54" 58" 47" 47"

Tax Map _51 Parcel _23 GPR Zone: B1

Parcel of Record: N

Test @ 20 1-24"

Site:	AH4
~	2 21 1

Name: Davis

Location: Timmons Road

Soil Type WsA

Soil Profile

Date 2/15/05

0-12 Dark brown fine sandy loam

12-24 Brown fine sandy clay loam, 2" ribbon

24-47 Brown fine sandy loam

47-72 Yellow fine sandy loam

2" Pz

Water Table Readings

Date	Reading
2/18/05	60"
2/24/05	66'
3/3/05	000
	2360
3/11/05	25
3/18/00	64"
4/1/05	571
	S
	**

Tax Map <u>51</u> Parcel <u>23</u>
GPR Zone: B1
Parcel of Record: N

Test 20"