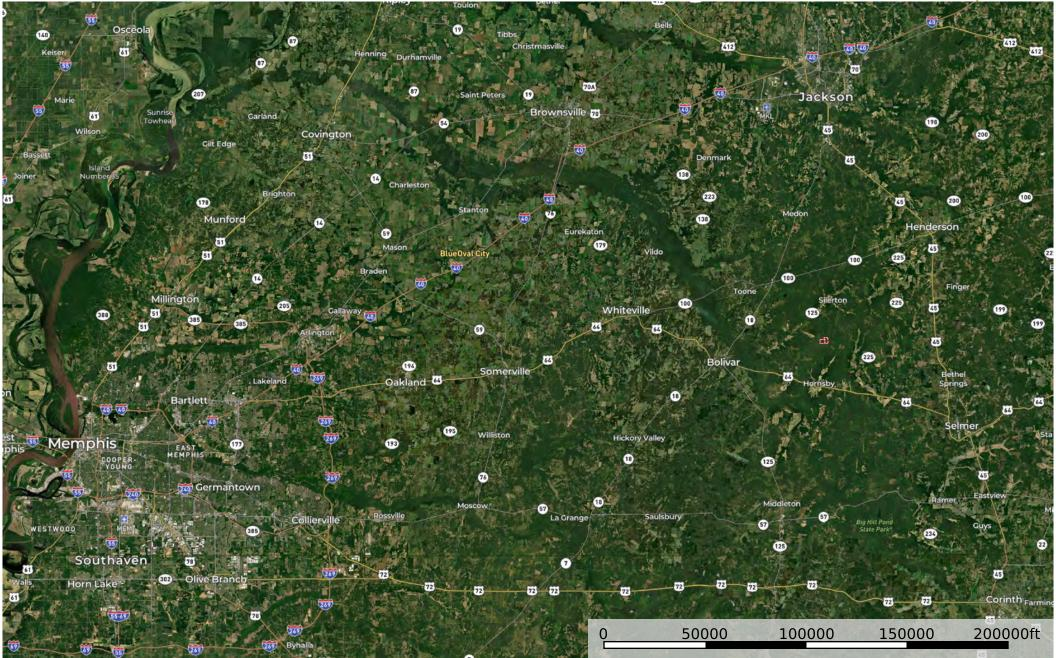
Tull Road Tract Hardeman County, Tennessee, 194 AC +/-



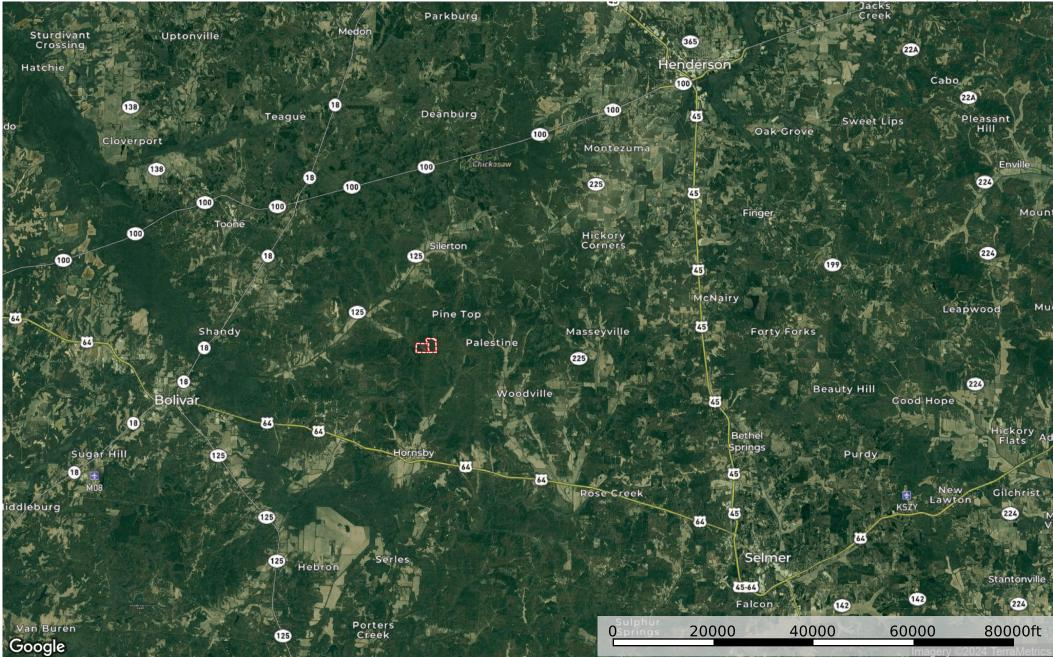


Boundary



## Tull Road Tract Hardeman County, Tennessee, 194 AC +/-

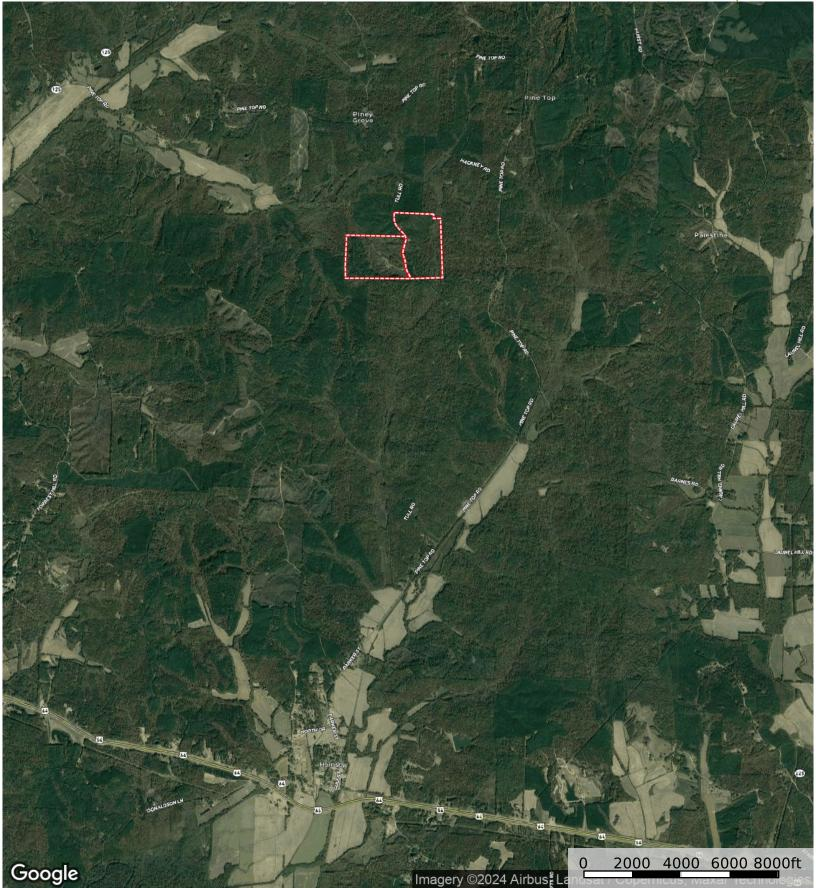




Boundary





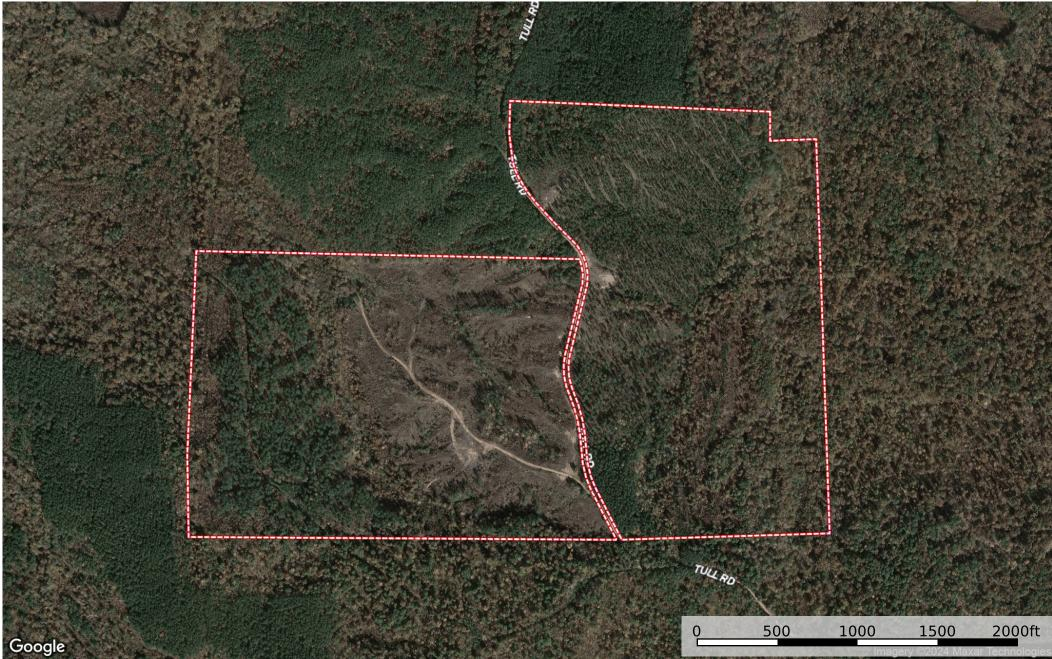


Boundary

452 Upchurch Lane





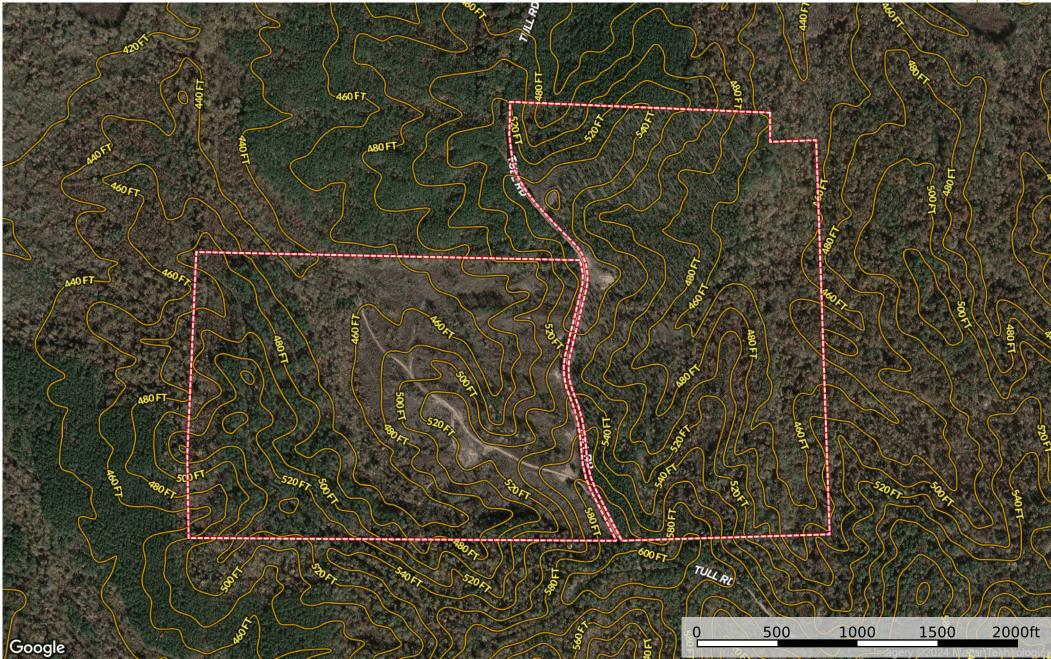


D Boundary



## Tull Road Tract Hardeman County, Tennessee, 194 AC +/-





Boundary





+/- 194 GIS Acres

State of the	Contraction of the		
Stand	Timber Type	Acres	
6	2000 Unthinned Pir		
9	1986 Thinned Pine	45	
10-T	1998 Thinned Pine	30	California 1
25	2021 Premerch Pine	45	
30	Hardwood Regen	68	
33	Hardwood/Regen	3	
	Total Acres	194	
	Total Ticres	174	
AND A THE		- Alto	
1 2 2 2 2 1 2 1 2 1 2 1 2 1 2 1 2 1 2 1	A CONTRACTOR		<u> </u>
The states			
	and the second		
and the second	20		
	30		
and the second			

and a start	alle a star	. March	No. A STREET		
100	and the set	and the state			1200
		1			
0 ft	500 ft	1000 ft	1500 ft	2000 ft	2500 ft