

# THE WAYNE 32

## | PROPERTY | PROFILE

#### **LOCATION:**

- Wayne County, MS
- Strickland Road Frontage
- 20± Miles South of Waynesboro

#### **COORDINATES:**

• 31.564300, -88.849441

#### **PROPERTY USE:**

- Hunting
- Home/Cabin Site
- Timberland


#### PROPERTY INFORMATION:

- 32± Acres
- County Road Frontage
- Gently Rolling Terrain
- Young Natural Mixed Timber
- Power and Water Nearby
- DeSoto National Forest Frontage

#### TAX INFORMATION:

2023 - \$135 Estimated

- Part of 203-24-00000200
- Part of 203-13-00000700



## **WELCOME TO THE WAYNE 32**

HAVE YOU BEEN SEARCHING FOR LAND IN THE HEART OF THE DESOTO NATIONAL FOREST TO BUILD A HOME, START A MINI FARM, HUNT OR REPLANT

IN TREES FOR INVESTMENT? This 32± acre tract in Wayne County, MS offers frontage on Strickland Road with utilities available. This property is located approximately 20 miles south of Waynesboro, conveniently located to Laurel and Hattiesburg for dining and entertainment. The property make-up consists of gently rolling terrain, mostly cutover with some scattered trees. Bordering the National Forest gives you access to thousands of acres of public hunting and unlimited recreation potential. Public fishing is less than a half mile away on Thompson Creek. Additional acreage is available. A survey is required.

Contact Dennis West or Hunter Wadley today to schedule a private showing.



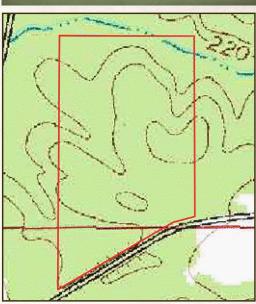


2121 5th St., Ste 206 - Meridian, MS 39301 | O: 769-760-0005 | smalltownproperties.com Information to Delicate to be a

land id. LINK


## TOPOGRAPHY MAP





Directions from Waynesboro, MS: Travel south on Hwy 63 to Strickland Road and turn right. Travel approximately 6 miles to the property on the right.

### **LINK TO GOOGLE MAP DIRECTIONS**



& REAL ESTATE

STRICKLANDRD



HUNTER WADLEY | LAND SPECIALIST C: 601-410-1992 | hunter.wadley@smalltownproperties.com

C: 601-248-4396 | dennis@smalltownproperties.com