

🕢 Great Sky Gate 👔 Well — Primary Road 🏹 Boundary

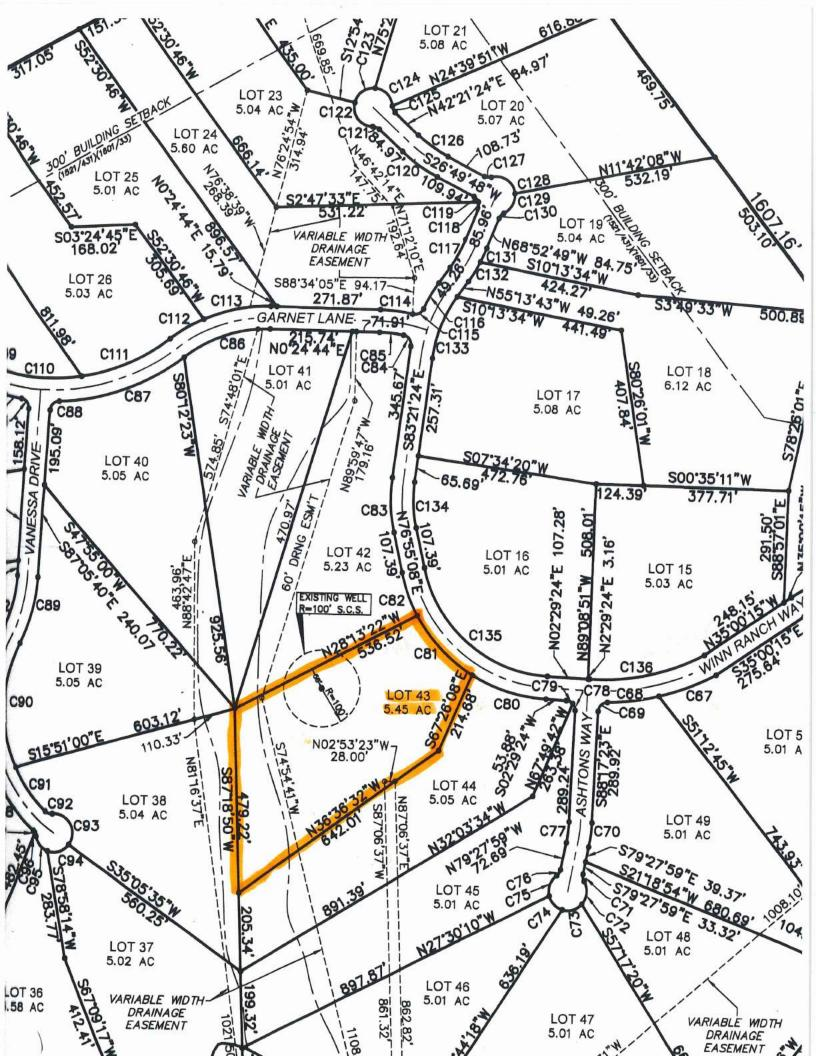
**Reno Realty Group** P: 830-257-5777 w

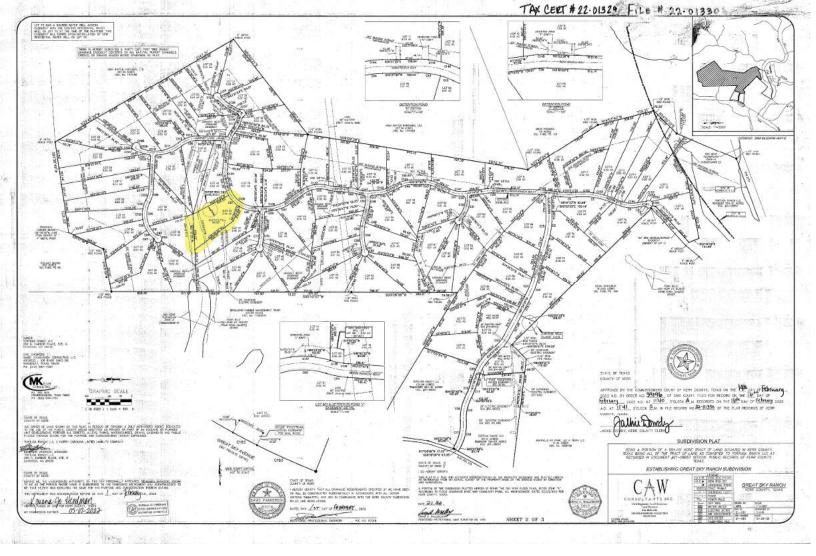
www.RenoRealtyGroup.com

1614 Sidney Baker, Kerrville, TX 78028



The information contained herein was obtained from sources deemed to be reliable. MapRight Services makes no warranties or guarantees as to the completeness or accuracy thereof.





STATE OF TEXAS

# 22-00991

COUNTY OF KERR

## DECLARATION OF RESTRICTIONS, CONDITIONS, EASEMENTS, COVENANTS, AGREEMENTS, LIENS, AND CHARGES OF THE GREAT SKY RANCH SUBDIVISION

This Declaration made this the 31 day of Juney 2022, by:

TORTUGA RANCH LLC, a North Carolina Limited Liability Company Hereinafter termed, "Declarant"

## WIINESSETHI

WHEREAS, Declarant is the owner of the following tracts of land (herein the "Property" or "Properties" or the "Subdivision"):

TRACT ONE: All that certain tract or parcel of land, lying and being situated in the County of Kerr, State of Texas, and being 483.236 acres, more or less, out of the W.T. Crook Survey No. 62, Abstract No. 112; the W.T. Crook Survey No. 63, Abstract No. 116; the G.W. Brazeal Survey No. 392, Abstract No. 44; the B.S. & F. Survey No. 3, Abstract No. 66; the Casper Real Survey No. 4, Abstract No. 860; the Casper Real Survey No. 1589, Abstract No. 942; the H. M. Burney Survey No. 2551, Abstract No. 1891; the H.M. Burney Survey No. 1764, Abstract No. 880; and the Andrew B. Paris Scrap File No. 15629, Abstract No. 2085, and being more particularly described by metes and bounds on **Exhibit "A"** attached hereto and made a part hereof for all pertinent purposes;

TRACT TWO: All that cortain tract or parcel of land, lying and being situated in the County of Kerr, State of Texas, and being 1.887 acres, more or less, out of the W. T. Crook Survey No. 63, Abstract No. 116 and the W. T. Crook Survey No. 62, Abstract No. 112, and being more particularly described by metes and bounds on **Exhibit "A"** attached hereto and made a part hereof for all pertinent purposes;

TRACT THREE: All that certain tract or parcel of land, lying and being situated in the County of Kerr, State of Texas, comprising 68.978 acres, more or less, out of the W.T. Crook Survey No. 61, Abstract No. 111 and the Grace McBryde Scrap File No. 15620, Abstract No. 2084, and being more particularly described by metes and bounds on **Exhibit** "A" attached hereto and made a part hereof for all pertinent purposes; and

SAVE AND EXCEPT THEREFROM the following tracts from the Property:

TRACT A: Being a 24.96 of an acre tract of land, situated in Kerr County, Texas, being out of the W.T. Crook Survey No. 61, Abstract No. 111 and being a portion of a 554.101 acre tract of land as conveyed to Tortuga Ranch LLC as recorded in Document #21-08857 Official Public Records of Kerr County, Texas, said tract of land being more particularly described by metes and bounds on **Exhibit "B"** attached hereto and made a part hereof for all pertinent purposes.

TRACT B: Being a 19.40 of an acre tract of land, situated in Kerr County, Texas, being out of the W. T. Crook Survey No. 61, Abstract No. 111 and being a portion of a 554.101 acre tract of land as conveyed to Tortuga Ranch LLC as recorded in Document #21-08857 Official Public Records of Kerr County, Texas, said tract of land being more particularly described by metes and bounds on **Exhibit "C"** attached hereto and made a part hereof for all pertinent purposes.

WHEREAS, it is the desire and intention of Declarant to sell the above described real property and any property annexed hereto by a set of Supplemental Restrictions and to impose upon it mutual beneficial restrictions, conditions, easements, covenants,

agreements, liens, and charges under a general plan or scheme of improvement for the benefit of all the said lands and future owners of said lands;

NOW, THEREFORE, Declarant declares that all of the property described above is held and shall be held, conveyed, hypothecated, encumbered, leased, rented, used, occupied, and improved subject to the following provisions, restrictions, conditions, easements, covenants, agreements, liens, and charges, all of which are declared and agreed to be in furtherance of a plan for subdivision improvements and sale of said real property and are established and agreed upon for the purpose of enhancing and protecting the value, desirability, and attractiveness of said real property and every part thereof, all of which shall run with the land, be appurtenant thereto and shall be binding on all parties having acquired any part thereof.

#### ARTICLE I. DEFINITIONS.

The following terms as used in this Declaration and Supplemental Declaration of Restrictions are defined as follows:

- (a) "Articles" means the Articles of Incorporation of the Association.
- (b) "Association" shall mean or refer to Great Sky Ranch Property Owners' Association, Inc.
- (c) "Board" means the Board of Directors of the Association.
- (d) "Bylaws" means the Bylaws of the Association.
- (e) "Committee" shall mean the Architectural Control

Page [ 3

14

Committee as referred to in Article VII, Section 2 hereof.

- (f) "Declarant" means Tortuga Ranch LLC or its successors and/or assigns, if such successors or assigns should acquire the undeveloped and unsold lots or acreage from the Declarant for the purpose of Development.
- (g) "Declaration" means this Declaration of Restrictions, Conditions, Easements, Covenants, Agreements, Liens, and Charges, and any amendments thereto.
- (h) "Developer" means Tortuga Ranch LLC, or its successors and/or assigns, if such successors or assigns should acquire the undeveloped and unsold lots or acreage from the Declarant for the purpose of Development.
- (i) "Development" means all real property situated in Kerr County, Texas in the aforementioned surveys and a part of the Great Sky Ranch Subdivision and all other property which may be annexed thereto as provided herein.
- (j) "Owner" means any person, firm, corporation, trust or other legal entity, including Developer, who holds fee simple title to any lot.
- (k) "Supplemental Declaration" means any Declaration filed for record in Kerr County, Texas, subsequent to the filing of record of this document; or in the event of real property being annexed to the Development, the recorded Supplemental Declaration which incorporates the provisions of this Declaration therein by reference. In either event, the Supplemental Declaration shall include a description of the real property in the Development subject to the provisions of this Declaration and shall designate the permitted uses of such property.
- "Improvements" means all buildings, out-buildings, streets, roads, driveways, parking areas, fonces and retaining walls and other walls, poles, antennae, and other structures of any type or kind.
- (m) "Lot" means any numbered or unnumbered lot or parcel of land within the Development.
- "Common Area" shall mean all real property (including the improvements thereto) leased, owned or maintained by

the Association for the common use and enjoyment of the owners. By way of illustration, Common Area may include, but not necessarily be limited to, the following: private streets, signs, street medians, entry gates, landscaping, lighting, entrance signs, walls, ponds, docks, recreational areas, equipment and other similar or appurtenant improvements.

(o) "Roadway(s)" shall mean the paved and unpaved streets and roads providing ingress, egress and regress to the Lots and are more particularly shown, delineated and described in the Plat of the Subdivision.

# ARTICLE II. PRINCIPAL USES

This Declaration shall designate the principal uses of lots, which are made subject to this Declaration. If a use other than that set out herein is designated, the provisions relating to permissible uses may be set forth in a Supplemental Declaration. The provisions for single family residential use of a lot are set forth below:

The following are restrictions affecting the above described real property and will be included in the decd of conveyance and shall be deemed covenants running with the land, to- wit:

1. Lots will be limited to Single Family residential use only and no commercial use is permitted unless expressly allowed herein. There shall be no mobile homes installed on the property. Additional structures are allowed on the property such as cabins, barndominiums, short-term rentals, guest houses, detached garages, and storage buildings. They must be built and maintained in the same fashion as a single family residence. The total number of single family residences and additional enclosed structures erected on a Lot shall not exceed four.

Single-family residences erected or constructed for 2. use as a primary residence subsequent to November 1, 2021 shall contain a minimum of 2,000 square feet of living area, and be constructed of at least 50% masonary or other material compatible with "Hill Country Style". No dwelling of any kind constructed on the Property shall be of exterior colors that contrast with the surrounding environment of the Hill Country. All other guest homes, cabins, barndominiums and short-term rentals that are not constructed for use as a primary residence erected or constructed subsequent to November 1, 2021 shall contain a minimum of 800 square feet of living area. For purposes of this restriction the term "living area" shall mean that area of a structure which is heated and cooled, exclusive of porches, breezeways, carports, garages or basements.

ŝ

3. All perimeter fences erected on any lot shall be of new material and erected in accordance with professional fence building standards regarding quality and appearance. Perimeter fences erected upon the perimeter boundary of the Subdivision shall be erected as a high fence/wildlife

enclosing fence approved by the Architectural Control Committee. A perimeter fence erected upon a lot which is burdened by an easement granted to the Lower Colorado River Authority (LCRA) shall include a gate or gates where the easement crosses the perimeter boundary that permits passage by LCRA and is constructed in compliance with LCRA requirements for construction quality and width.

4. Except for placement of entrance and other gates, fences, roadways, wells, well houses, and septic systems, nothing shall be stored, placed or erected on any lot nearer than 25 feet from any side or rear boundary line of such lot that abuts another lot in the subdivision or within 50 feet of a right of way line of a roadway easement abutting a lot.

5. Livestock other than swine are allowed. There shall be no commercial livestock feeding operation conducted on the property.

6. Abandoned or inoperative equipment, vehicles or junk shall not be permitted on any lot. Property owners are to keep their respective lot clean and neat in appearance and free of litter at all times.

7. Subdivision of a Lot is not permitted unless (1) Developer approves in writing, (2) the subdivided lots exceed five acres for each subdivided lot, and (3) the Page 7 Subdivision is in compliance with the Ordinances/Regulations of Kerr County, Texas.

This is not a campground. Recreational vehicles, 8. travel trailers, buses and/or industrial homes shall not be used as a permanent or temporary dwelling on the Property, provided however RV camping in quality, professionally manufactured, non-permanent housing that is situated on the Lot in a location not visible from the street abutting the Lot is permitted for a maximum of seven (7) days per month. Tent camping is expressly prohibited. Harvesting and taking of wildlife on Lots less than 9. 10 acres in size is prohibited. The Owner, and his immediate family, of a lot or abutting lots which in the aggregate exceed 10 acres may annually harvest by shotgun, bow and arrow or crossbow up to two (2) whitetail deer, black buck antelope, axis or other exotic animal, or a combination of native or exotic animals, that does not exceed two (2) animals in a calendar year. The use of a centerfire firearm is prohibited. Shooting of varmints, predators or wildlife to protect the Property or Owner is permitted.

10. The Directors of the Association may elect to qualify the Property for 1-d-1 (Open-Space) Agricultural Use pursuant to Chapter 23, Subchapter D of the Texas Tax Code Page 8 by wildlife management use. Owners appoint the Association as their agent to file the application and Owners shall cooperate in the implementation of the wildlife management plan and shall perform wildlife management practices necessary to qualify wildlife management land for 1-d-1 appraisal.

11. Shooting ranges or persistent discharge of guns is prohibited.

12. Without express written approval by Declarant, no sign advertising that a lot is for sale shall be erected or displayed on a lot. This prohibition shall be released when Declarant or its successors or assigns, no longer own a lot in the Subdivision.

13. Notwithstanding the prohibition of commercial use in paragraph (1) above, and as exceptions thereto, (i) a Lot may be used for raising livestock, poultry or other animals, except swine, (ii) a Lot may be used for raising agricultural crops, including hayfields, vineyards,, fruit trees, pecan groves, permanent grass (hay meadows or grazing pastures), and lavender fields, (iii) a Home Business Activity may be conducted on a Lot, and (iv) a short term rental may be operated on a Lot. For purpose of these restrictions, the term "short term rental" shall mean a lodging service within rooms of the principal Page [9 dwelling or in a separate guest house. The phrase "Home Business Activity", as used herein, is defined as a business activity occurring in a residence or an accessory building or garage associated with a residence, which: (i) is managed and owned by one or more persons residing in the residence;

(ii) has no employees;

(iii)has no commercial sign, display or show window; and (iv) involves only incidental sales or exchanges of products or services on the premises, and does not generate any significant pedestrian or vehicular traffic.

14. Kennels for more than 3 dogs on a lot are prohibited.15. Public facilities, churches and other facilities for the assembly of the public is prohibited.

16. <u>Required Construction.</u> All primary residences and storage buildings shall be of new construction and shall have concrete foundations. All metal buildings shall have factory-applied painted finish siding.

17. <u>Nuisance</u>. No business or activity shall create or emit offensive odors or otherwise constitute a nuisance to surrounding properties and owners thereof.

18. <u>Waste Disposal.</u> All toxic or environmentally hazardous material shall be disposed of off site. Such disposal shall be in compliance with all laws and Page 10 regulations of any governmental authority.

19. <u>Open Burning.</u> No open burning of trash, garbage, wood, leaves, paper or any other substance is permitted, except only for burning of trees and brush incidental to the clearing of land.

20. Incinerators. Incinerators are prohibited.

21. <u>No Manufactured Homes, Stc.</u> No manufactured homes, modular home, mobile home or trailer house shall be placed, erected or permitted to remain on the Property, nor shall any structure of a temporary character be placed or allowed to be left on the Property except for temporary construction offices or construction office trailers. Manufactured homes, modular homes, mobile homes, trailer houses, irrespective of whether or not the axles and/or wheels have been removed from same, and irrespective of whether or not such manufactured home, modular home, mobile home or trailer house has been permanently attached to the land, or set upon a concrete foundation or any other kind of foundation, are specifically prohibited.

# Private Roads Disclosure

Tortuga Ranch LLC is the developer of that tract or parcel of land located in Kerr County, Texas, and known as Great Sky Ranch Subdivision, a platted subdivision.

Developer or Developer's assigns shall dedicate various Page 11 rights-of-ways and easements, all of which are private roads and are not for the general public's use.

As a private road and not a public road, the responsibility for maintenance of the roads is placed upon the property owners and said maintenance shall be governed by the Home Owners' Association that will be established and named Great Sky Ranch Property Owners' Association, Inc.

Developer shall have the right to improve said roadways until turned over to the Home Owners' Association. Kerr County will <u>never</u> accept these roads for maintenance and upkeep.

#### ASTICLE ITI.

#### EASEMENTS

### A. UTILITY EASEMENTS

Section 1. Existing Easements. Declarant and Declarant's predecessors in title have heretofore granted, created and dedicated by several recorded instruments, and related rights affecting the certain easements Properties. All dedications, limitations, restrictions, and reservations and all grants and dedications of easements and related rights heretofore made by Declarant and Declarant's predecessors in title affecting the Properties are incorporated herein by reference and made a part of this Declaration for all purposes, as if fully set forth herein,

and shall be construed as being adopted in each and every contract, deed or conveyance executed or to be executed by or on behalf of Declarant conveying any part of the Properties.

Section 2, Reservation of Utility Easements. Declarant reserves unto Declarant and any public or private providers of utility services to the Subdivision, and their respective successor and/or assigns, perpetual easements (the "Utility Easements") for the installation and maintenance of utilities and all necessary appurtenances thereto, whether installed in the air, upon the surface or underground, along and within, (i) all Roadways, (ii) twenty-five (25) feet along and outside of all boundaries of the Roadways, (iii) ten (10) feet of the rear, front and side boundary lines of all Lots, and (iv) twenty (20) feet along the entire perimeter boundary of the Subdivision; with the authority to place, construct, operate, maintain, relocate and replace utility lines, systems and equipment thereon. Nothing shall be placed or permitted to remain within the easement areas which may damage or interfere with the installation and maintenance of utilities. The easement areas within each Lot and all Improvements within it shall be maintained by the Owner of the Lot, except as otherwise provided in this Declaration and except for those Improvements for which an authority or utility provider is responsible. Utility providers shall have all of the rights

and benefits necessary and convenient for the full enjoyment of the rights herein granted, including, but not limited to the free right to ingress to, and egress from, easement areas, and the right from time to time to cut and trim all trees, undergrowth and other obstructions that may injure, endanger or interfere with the installation, operation or maintenance of utilities. Declarant shall have the right, without the necessity of joinder by any Owner, to execute and deliver any and all instruments that may be required by any provider of such utilities in order to grant or assign such provider the right to utilize the easement reserved hereby to provide such utilities.

Section 3. Changes, Additions, and Reservations. Declarant reserves the right to make changes in and additions to the easements described in this Article III for the purpose more efficiently and economically installing any of. Improvements. Further, Declarant reserves the right, without the necessity of the joinder of any Owner or other person or entity, (i) to grant, dedicate, reserve or otherwise create utility purposes, (including, without for easements limitation, water, sewer, gas, electricity, telephone, cable television, and drainage) in favor of any person or entity furnishing or to furnish utility services to the Property, but only to the extent reasonably necessary and appropriate,

and (ii) to execute and deliver any and all instruments and documents in connection therewith, including, without limitation, any and all instruments and documents that may be required by any provider of such utilities.

Section 4. Title to Easements and Appurtenances Not Conveyed. Title to any Lot conveyed by Declarant by contract, deed, or other conveyance shall not be held or construed in any event to include the title to any roadways or any drainage, water, gas, sewer, storm sewer, electric light, electric power, cable television line, telegraph or telephone way, or any pipes, lines, poles, or conduits on or in any utility facility or appurtenances thereto, constructed by or under Declarant or its agents through, along or upon any Lot or any part thereof to serve said Lot or any other portion of the Properties, and the right to maintain, repair, sell, or lease such appurtenances to any municipality or other governmental agency or to any public service corporation or to any other party is hereby expressly reserved in Declarant and the Association's Board of Directors.

Section 5. Installation and Maintenance. There is hereby created an easement upon, across, over and under all of the Common Areas for ingress and egress in connection with installing, replacing, repairing, and maintaining all utilities, including, but not limited to, water, sewer,

electricity, gas, cable television and telephones, appurtenances thereto. By virtue of this easement, it shall be expressly permissible for the utility companies and other entities supplying service to install and maintain pipes, wires, conduits, service lines, or other utility facilities or appurtenances thereto, on, above, across and under the Common Area within the utility easements from time to time existing and from service lines within such easements to the point of service on or in any structure situated upon the Notwithstanding anything contained in this Properties. paragraph, no sewer, electrical lines, water lines, or other utilities or appurtenances thereto may be installed or relocated on the Common Arcas until approved by Declarant or the Association's Board of Directors.

Section 6. Emergency and Service Vehicles. An easement is hereby granted to all police, fire protection, ambulance and other emergency vehicles, and to garbage and trash collection vehicles, and other service vehicles to enter upon the Common Area in the performance of their duties. Further, an easement is hereby granted to the Association, its officers, agents, employees and management personnel to enter the Properties to render any service.

Section 7. No Liability for Damage to Improvements. Declarant shall not be liable to any Owner for any damage to Page 16 any vegetation (including, without limitation, shrubbery, trees, lawns or flowers) or other Improvements situated within such easement area, as a result of any activity relating to the construction, maintenance, operation, or repair of any utility lines or facilities in any such easement area. A provider of utility services shall not be liable to any Owner for any damage to any vegetation (including, without limitation, shrubbery, trees, lawns or flowers) or other Improvements situated within such easement area, as a result of any activity relating to the construction, maintenance, operation, or repair of any utility lines or facilities in any such easement area, except to the extent liability or obligation to repair any such damage arises out of this Declaration, or any State, County, or Municipal statutes, ordinances, rules or regulations, or the custom and practice of such utility provider. Prior to the construction of any utilities on a developed lot ("developed lot" shall mean any Lot which has a Single Family Dwelling constructed thereon), Declarant and the Association reserves the right to require that the utility provider pay the cost of repairing and restoring the easement area to the same condition as it was prior to construction.

Section 8. Access Easements. Declarant hereby reserves for itself and its successors and assigns, and the Association Page | 17 is hereby granted, a non-exclusive right of access to and easement across all lots for purposes of exercising their respective rights or performing their respective duties under these Declarations (including, without limitation, any rights or duties of maintenance or repair).

Section 9. Entryway Easement. Declarant hereby reserves for itself and its successors and assigns, and the Association is hereby granted, an easement over, across, and upon the Entryway Feature Easement upon Tract B and Tract E as shown and depicted on the plat of the Subdivision recorded in Kerr County, Texas, for the erection, maintenance, repair and replacement of entryway features, gates and fencing as well as all landscaping and for the erection, repair, maintenance and replacement of a community postal mailbox distribution receptacle and access across the entry easement for Owners to access the postal mailbox receptacle.

Section 10. Drainage Easements. Easements for drainage ("Drainage Easements") throughout the Subdivision are reserved along and within the Roadways and as shown and delineated on the Plat of the Subdivision. The Drainage Easements are reserved by Declarant, for Declarant and Declarant's successors and assigns. Declarant reserves the right: (i) to construct drainage channels and install culverts along and within the Drainage Easements, and (ii) to Page 18 construct water retention berms (the "Water Retention Berms") to be situated within the Drainage Easements. Declarant shall have all of the rights and benefits necessary and convenient for the full enjoyment of the rights herein granted, including, but not limited to the free right of entry onto all Lots for the purpose of construction and installation of any drainage channel, culverts and Water Retention Berms, and the right to cut and trim all trees, undergrowth and other obstructions that may interfere with the construction or installation of any drainage channels, culverts and Water Retention Berms. No owner of any Lot in the Subdivision may perform or cause to be performed any act which would alter or change the course of such drainage easements in a manner that would divert, increase, accelerate or impede the natural flow of water over and across such easements. More specifically, and without limitation, no Owner may:

(1) alter, change or modify the existing natural vegetation of the drainage easements in a manner that changes the character of the original environment of such easements;

(2) alter, change or modify the existing configuration of the drainage easements, or fill, excavate or terrace such easements or remove trees or other vegetation therefrom without the prior written approval of the Architectural Control Committee;

(3) construct, erect or install a fence or other structure of any type or nature within or upon drainage easements which will impede the natural flow of water over said easement.

(4) permit storage, either temporary or permanent, of any type upon or within such drainage easements without the prior written approval of the Architectural Control Committee; or

(5) place, store or permit to accumulate trash, garbage, leaves, limbs or other debris within or upon the drainage easements, either on a temporary or permanent basis.

After the initial construction of any drainage channels, culverts and Water Retention Berms by Declarant, the Association shall have the right to, and shall be responsible for, the maintenance and repair of such drainage channels, culverts and Water Retention Berms to the "extent required in order to cause them to adequately perform the drainage and water retention function for which they were initially constructed; provided that the Owner of a Lot on which a Drainage Easement, drainage channel, culvert and/or Water Retention Berm is situated shall be responsible for the normal, day-to-day maintenance of such areas on such Owner's Lot (including, without limitation, mowing such areas, and keeping such areas free from trash, garbage, leaves, limbs and other debris), and for any maintenance or repairs caused by any violation by such Owner of the restrictions provided for in these Declarations. The failure of any owner to comply with the provisions of this Section 10 shall in no event be deemed or construed to impose liability of any nature on the

Association and/or Declarant, and such Association and/or Declarant shall not be charged with any affirmative duty to police, control or enforce such provisions. The drainage easements provided for in this provision shall in no way affect any other recorded easement in the Subdivision.

### ARTICLE IV.

# DEDICATION OF ROADWAY/RESERVATION OF RIGHTS

Section 1. Dedication of Roadways. Declarant will construct the streets and roads over the roadways which provide ingress, egress and regress to the Properties (the "Roadway or Roadways"). Declarant hereby dedicates the Roadways for the common use of all Owners, and does hereby grant to all such Owners, their heirs, successors and assigns, and their agents, licensees, guests, tenants, invitees and permittees, the free nonexclusive and uninterrupted use, liberty, privilege and easement of passage in and along the Roadways, together with free ingress, egress and regress, over and across the same, at all times and seasons forever, in, along, upon and out of said way (the "Roadway Easement"). The right to use and enjoy the Roadway Easement shall exist in favor of and shall inure to the benefit of the Owners, and each of them, and each of their respective heirs, successors and assigns, and their respective agents, licensees, tenants, guests, invitees and permittees in common with each other,

the Declarant, the Declarant's successors and assigns, and their respective agents, licensees, tenants, guests, invitees and permittees. The Roadway Easement shall further be deemed an easement appurtenant to the Property, and each and every portion thereof. The right of ingress and egress provided by the Roadway Easement may be exercised by any reasonable means, whether now in existence or known or whether by a means which may come into existence in the future, and regardless of any increased burden which may result from such use.

<u>Section 2. Reservation of Right to Create and Dedicate</u> <u>Additional Roadways.</u> Declarant reserves the right, without the necessity of the joinder of the Association or any Owner or other person or entity, (i) to grant, dedicate, reserve or otherwise create additional roadway easements within the portions of the Property then owned by Declarant, (ii) to construct additional roads along any such additional roadway easements, and (iii) to execute and deliver any and all instruments and documents in connection therewith, including, without limitation, any amendment(s) to this Declaration. All such additional roadways shall be included within the term "Roadways" for purposes of this Declaration, shall be considered part of the Common Areas, and shall be maintained by the Association as provided for herein.

Section 3. Reservation of Construct Right to Turnover, Declarant and/or the Until Improvements. Association shall have the exclusive right to construct Improvements in the Common Areas. From and after Turnover, the Association, and the Association's successors and assigns, shall have the exclusive right to construct Improvements in the Common Areas and to adopt and enforce rules and regulations controlling the rights of Owners to the use and enjoyment of the Common Areas.

Section 4. Limitation of Use of Roadways. The Roadways shall not be used by an Owner to provide access to or regress from any real property abutting the Subdivision. The roadway easements are appurtenant to the Lots within the subdivision and the use of the roadway easement to provide access to any real property not a part of the Subdivision is prohibited. The prohibition shall not apply to Addition of Land, Article V, when exercised by Declarant.

Section 5. Maintenance of Common Areas. The Association shall have the exclusive right to repair, replace and maintain the Common Areas, including, without limitation, the Roadways.

Section 6. Maintenance of Perimeter Fences. The Association shall have the right, but not the obligation, to maintain and repair all fences along the perimeter boundaries Page 23 of the Subdivision (the "Perimeter Fences"). Costs of maintenance and repair by the Association shall be a charge upon the Lot Owner and reimbursed to the Association upon demand to the Lot Owner.

Section 7. Grant of easement to 19.41 acre Tract and the 24.96 acre Tract. Declarant reserves the right to grant and convey easements for ingress, egress and regress over the portion of the Roadways that abuts the following described tract of land:

TRACT A: Being a 24.96 of an acre tract of land, situated in Kerr County, Texas, being out of the W.T. Crook Survey No. 61, Abstract No. 111 and being a portion of a 554.101 acre tract of land as conveyed to Tortuga Ranch LLC as recorded in Document #21-08857 Official Public Records of Kerr County, Texas, said tract of land being more particularly described by metes and bounds on **Exhibit "B**" attached hereto and made a part hereof for all pertinent purposes.

TRACT B: Being a 19.40 of an acre tract of land, situated in Kerr County, Texas, being out of the W. T. Crook Survey No. 61, Abstract No. 111 and being a portion of a 554.101 acre tract of land as conveyed to Tortuga Ranch LLC as recorded in Document #21-08857 Official Public Records of Kerr County, Texas, said tract of land being more particularly described by metes and bounds on **Exhibit** "C" attached hereto and made a part hereof for all pertinent purposes.

#### ARTICLE V.

#### ADDITION OF LAND

Section 1. Addition of Land. Declarant hereby reserves to itself and shall hereafter have the right, but not the obligation at any time and from time to time, in its sole and absolute discretion, and without notice to or the approval of

any party or person whomsoever or whatsoever, to impose this Declaration or a substantially similar Declaration upon additional property adjacent, contiguous or nearby to the Property (the "added Property"). Declarant may, at any time and from time to time, add any other lands to the Property, and upon such addition, this Declaration and the covenants, conditions, restrictions, obligations and roadway easements set forth herein shall apply to and inure to the benefit of the added land, and the rights, privileges, duties and liabilities of the persons subject to the Declaration shall be the same with respect to the added land as with respect to the lands originally covered by this Declaration, unless such supplemental Declaration shall provide for changes to the Declaration to deal with the unique character of Declarant's overall development plans for the added property. In order to add lands to the Property hereunder, Declarant shall be required only to record in the Official Public Records of Kerr County, Texas, a notice of addition of land (in the form of a Supplemental Declaration) containing the following provisions:

(a) A reference to this Declaration, which reference shall state the book and page numbers of the Official Public Records wherein this Declaration is recorded;

(b) A statement that the provisions of this Declaration shall apply to the added land;

(c) A legal description of the added land;

(d) A conveyance of an access easement over the roadway or roadways; and

(e) Any covenants, conditions, or restrictions that are different or unique to the added land.

#### ARTICLE VI.

#### WILDLIFE AND LIVESTOCK RESERVATION

The Association and/or assignee or tenants shall have the right to graze cattle or other livestock and maintain feeding and watering areas for wildlife on any owner's lot until such time as owner has enclosed the owner's lot by fence; and each owner and their respective heirs, successors and assigns by acceptance of title to an interest in a lot, hereby agree to indemnify and hold harmless Developer (and their respective tenants or assignees), from and against, and hereby waive and release any claims or causes of action such owner may have with respect to any injuries to any persons or any damages to any properties that may be caused by livestock on an owner's lot. The rights of the Association and/or assignees or tenants shall be subordinate to a purchase money, construction, mechanics and/or home equity lien upon any lot.

#### ARTICLE VII. PROPERTY OWNERS ASSOCIATION

#### Membership Covenant

All owners of lots in this subdivision shall become members Page 26

of the Association upon the execution, delivery, and recordation of a deed of conveyance of title to any lot or lots at the office of the Clerk of Kerr County, Texas.

Each owner of a lot subject to these covenants and restrictions shall maintain one (1) membership per lot with the exception of lot owners that own multiple lots will only receive a membership for each lot they are paying assessments. (See Assessments Section Two). All lot owners shall abide by the Bylaws of the Association as may be amended from time to time and further agree to pay to the Association an annual maintenance charge as hereinafter set forth.

#### Assessments

#### SECTION ONE

# Purpose for Assessments.

The Developer and its successors in interest, including the Association as herein provided shall, pursuant to these Declarations, have the power to levy assessments as herein provided for the purpose of financing the operations of the Association, acquiring general liability insurance for the Association and its members, errors and omissions insurance for the Board of Directors of the Association and maintaining roads, common areas and other improvements for services within or for the benefit of subdivision lots, including recreational areas, paved and unpaved roadways and/or utility easements of the subdivision in accordance with the

formula herein set forth.

#### SECTION TWO

Creation of Lien and Personal Obligation for Assessments. Each lot is and shall be subject to a lien and permanent charge in favor of the Developer or the Association in the event of transfer by the Developer to the Association of any and all rights and responsibilities it has under and pursuant to the terms of this indenture for the annual and special assessments set forth in Section Two and Three of this Article VI. Each assessment, together with interest thereon and cost of collection thereof as hereinafter provided, shall be a permanent charge and continuing lien upon the lot or lots against which it relates and shall also be the joint and several personal obligation of each lot owner at the time the assessment becomes due and payable and upon such owner's successor in title if unpaid on the date of the conveyance of the lot. Each and every owner covenants to pay such amounts to the Association when the same shall become due and payable. The purchaser of a lot at a judicial or foreclosure sale shall be Liable only for the assessments due and payable after the date of such sale. Purchasers of multiple lots within the subdivision shall pay only one (1) annual assessment unless their lot ownership is greater than three (3) lots. For each lot the purchaser owns over three (3), each additional lot shall be due an additional assessment. Lots do not have to be contiguous.

## SECTION THREE

Annual Assessments. No later than December 1 of each calendar year the Developer or the Association, as assignee of any and all rights and responsibilities of Developer, shall establish the annual assessments based upon the following considerations: (1)the cash reserve, if any, on account with a lending institution as created for the benefit of the lots of the subdivision; (2) the expenditures devoted to the benefit of the subdivision lots during the immediately preceding twelve (12) month period; and (3) the projected annual rate of inflation for the forthcoming year foreseeable for the county in which the land subject hereto is situate as determined by review of information available to any person, firm, or corporation by any governmental agency, lending institution or private enterprise which provides such statistical data upon request; provided that in any event the minimum annual assessment for 2022 on each lot shall be \$1,000.00 Dollars. Τn the event a lot owner desires to construct a residence on his or her lot there will be a \$500.00 deposit due to the association and will be designated to the road fund. If road damage due to construction occurs the lot owner will be responsible for restoring the road to its original condition. Once a lot owner has constructed a residence on the property, the Road Maintenance Assessment for such improved lot shall be \$100.00 per year.

Notwithstanding anything to the contrary contained in the Page 29

foregoing or elsewhere in this Declaration, Declarant/Developer and Declarant affiliates shall be exempt from all assessments relating to any lot or tract owned by Declarant/Developer or their affiliates. The and assigns or successors Declarant/Developer reserves the right to convey remaining unconveyed property on one occasion to a bundled lot purchaser and these lots will be exempt from all but an assessment for one lot until such time a lot is subsequently conveyed by the bundled lot purchaser, All remaining lots in the bundle will still be exempt from assessments over one lot. Assessments will apply to a lot once it is conveyed by the bundled lot purchaser.

Developer, or the Association as assignee of the Developer as herein provided, shall give written notice to each owner of each lot the annual assessment fixed against each respective lot for such immediately succeeding calendar year.

The annual assessments levied by the Developer or the Association as herein provided shall be collected by Developer or the Treasurer of the Association as provided in Section Five of this Article VI.

The annual assessments shall not be used to pay for the following expenses.

(a) Casualty insurance of individual owners for their lots and improvements thereon or for their possessions within any improvement thereon, any liability insurance of such owner insuring themselves and their families individually, which insurance coverage shall be the sole

Page | 30

315

responsibility of the owner(s);

- (b) Telephone, gas, sewer, cable television, or electrical utility charges for each lot which expense shall be the sole responsibility of each respective lot owner; and
- (c) Ad valorem taxes for any lot, improvement thereon, or personal property owned by owner of any lot.

#### SECTION FOUR

Special Assessments. In addition to annual assessments, the Developer, or the Association as assignee of the Developer as herein provided, may levy in any calendar year, special assessments for the purpose of supplementing the annual assessments if the same are inadequate to pay expenses and for the purpose of defraying in whole or in part the cost of any construction or reconstruction, repair or replacement of improvements on any lot or appurLenances thereto; provided, however, that any such special assessment by the Association shall have the assent of two thirds(2/3rds) of the votes represented, in person or proxy, at a meeting at which a quorum is present, duly called for the express purpose of approving such expenditure(s), written notice of which shall be sent to all lot owners not less than ten (10) days nor more than sixty (60) days in advance of such meeting, which notice shall set forth the purpose of the meeting. Any special assessments shall be fixed against the specific lot or lots for which expenditure is appropriated. The period of the assessment and manner of payment shall be determined by the Board of Directors

i.i

of the Association.

Damage Assessment. An Owner shall be liable for all damages to Common Area Improvements, including Roadways, arising out of or incident to negligent acts of Owner, Owner's contractors, agents, tenants and invitees. The Association shall levy a damage assessment in the amount of the cost to repair the damaged Common Area Improvement which shall be paid within thirty (30) days of delivery of the assessment demand to Owner. The damage assessment shall be secured by the lien securing annual and special assessments.

#### SECTION FIVE

Date of Commencement of Annual Assessments - Due Dates. Assessments are due in annual installments on or before January 1 of each calendar year, commencing in 2022, or in such other reasonable manner as the Developer or the Board of Directors of the Association as designee of the Developer by and through its Treasurer shall designate.

The annual assessment(s) provided for in this Article V shall, as to each lot, commence upon either the execution and delivery of or the recordation of a deed of conveyance, whichever in time first occurs ("commencement date".)

The first annual installment for each such lot shall be an amount (rounding the sum to the nearest whole dollar) equal to the annual assessment by the number of days in the current annual Page 32 payment period divided by the number of days in the current annual payment period and multiplied by the number of days then remaining in such annual payment period.

The Developer, or the Association as assignee of Developer, shall upon demand at any time, furnish any lot owner liable for any such assessment a certificate in writing setting forth whether the same has been paid. A reasonable charge may be made for the issuance of any certificate. Such certificate shall be conclusive evidence of any payment of any assessment therein stated to have been paid.

#### SECTION SIX

Effect of Non-payment of Assessments, the Personal Obligation of the Owner; the Lien; Remedies of Developer and/or its Assignees, including the Association. If an association is not paid on the date when due as hereinabove provided, then such assessment, together with any interest thereon and any cost of collection, including attorney fees as hereinafter provided, shall be a charge and continuing lien on the respective lot to which it relates and shall bind such property in the hands of the owner, his heirs, legal representatives, successors, and assigns for payment thereof. The personal obligation of the then owner to pay such assessment and related costs shall remain his personal obligation and if his successor in title assumes this personal obligation, such prior owner shall nevertheless remain as fully obligated as Page [33] before to pay the Developer or its assignee any and all amounts which said lot owner was obligated to pay immediately preceding the transfer of title thereto; and such prior lot owner and his successor in title who may assume such liability shall be jointly and severally liable with respect thereto, notwithstanding any agreement between such lot owner and his successor in title creating the relationship of principal and surety as between themselves other than one by virtue of which such prior lot owner and his successor in title would be jointly and severally liable to make any lot assessment payment.

Any such assessment not paid by the 15th day of March as herein set forth within which such assessment is due, shall bear interest at the rate of eight (8%) percent per annum from such date (delinquency date) and shall be payable in addition to the basic assessment amount then due and payable.

The Developer or its assigns, including the Association, may institute legal action against any owner personally obligated to pay any assessment or foreclose its lien against any lot to which it relates or pursue either such course at the same time or successively. In such event the Developer or its assigns, including the Association, shall be entitled to recover attorney's fees actually incurred but not exceeding fifteen (15%) percent of the amount of the delinquent assessment and any and all other costs of collection, including, but not limited to, court costs.

Page | 34

By the acceptance by owner of a deed or other conveyance for a lot in the subdivision, vests the Developer or its assigns, including the Association as herein provided, the right and power to institute all actions against him personally for the collection of such charges as a debt and to foreclose the aforesaid lien in appropriate proceeding at law or in equity.

The Developer and its assigns, including the Association as herein provided, shall have the power to bid on any lot at any foreclosure sale and to require, hold, lease, mortgage, and convey any lot purchased in connection therewith.

No owner shall be relieved from liability from any assessment provided for herein by abandonment of his lot or lots.

# SECTION SEVEN

Subordination of the Charges and Liens to Mortgages Secured by Promissory Notes. The lien and permanent charge for the annual and any special assessment Logether with interest thereon and any costs of collection) authorized herein with respect to any lot is hereby made subordinate to the lien of any mortgage placed on any lot if, but only if, all assessments with respect to any such lot having a due date on or prior to the date of such deed of trust is filed for record have been paid in full. The lien and permanent charge hereby subordinated is only such lien and charge as relates to assessments authorized hereunder having a due date subsequent to the date such lien of mortgage is filed for record prior to the satisfaction, cancellation or foreclosure of such lien of deed of trust or sale or transfer of any mortgaged lot pursuant to any proceeding in lieu of foreclosure or the sale under power contained in any deed of trust.

- Such subordination procedure is merely a subordination (a) and not to relieve any lot owner of the mortgaged property of his personal obligation to pay all assessments coming due at a time when he is a lot owner; shall not relieve such property from the lien and permanent charge provided for herein (except as to the extent the subordinated lien and permanent charge is extinguished as a result of such subordination or against the beneficiary of the lien of a deed of trust or his assignees or transferee by foreclosure or by sale or transfer in any proceeding in lieu of foreclosure or by power of sale); and no sale or transfer for such property to the beneficiary of the lien of any deed of trust or to any other person pursuant to a foreclosures sale, or pursuant to any other proceeding in lieu of foreclosure, or pursuant to a sale under power, shall relieve any existing or previous owner of such lot of any personal obligation, or relieve any subsequent lot owner from liability for any assessment coming due after such sale or transfer of title to a subdivision lot.
- (b) Notwithstanding the foregoing provision, the Developer or its assigns, including the Association as herein provided may, in writing at any time, whether before or after any lien of deed of trust is placed upon a subdivision lot, waive, relinquish or quitclaim in whole or in part the right of Developer or its assigns, including the Association as herein provided, to any assessment provided for hereunder with respect to such lot coming due during the period while such property is or may be held by any beneficiary of the lien of any deed of trust pursuant to the said sale or transfer.

#### SECTION EIGHT

Exempt Property. Each lot shall be exempt from the assessments created hereunder until the execution and delivery of

Page | 36

a deed from the Developer, its successors and/or assigns in interest to an owner making the lot conveyed subject to these Declarations.

# ARTICLE VIII.

# ARCHITECTURAL CONTROL COMMITTEE

Section 1. Development Objectives. The aesthetic and ecological quality of the Properties requires that all improvements be compatible with other Improvements and be in harmony with the natural surroundings. To this end, an Architectural Control Committee (sometimes hereinafter called "the Committee") has been created as described in Section 2 of this Article. The Architectural Control Committee has the responsibility to carry out the goals and functions that have been adopted, and are described below, and which may be amended from time to time.

Section 2. Architectural Control Committee. The Architectural Control Committee shall be composed of three members selected and appointed by the Board of Directors of the Great Sky Ranch Property Owners' Association, Inc. and may include members of such Board. The Board of Directors shall have the exclusive right and power at any time, and from time to time, to create and fill vacancies on the Architectural Control Committee. The Committee reserves the Page 37 right from time to time to file instruments in the Real Property Records of Kerr County, Texas designating its then current composition.

# Section 3. Goal of Architectural Control Committee.

The goal of the Committee is to encourage the construction of improvements of good architectural design, quality and proper size. Improvements should be planned and designed with particular attention to the design and aesthetic appearance of the exterior and the use of such materials as will, in the judgment of the Committee, create an attractive and harmonious blend with existing Dwellings and the natural surroundings. The Committee may disapprove the construction or design of an improvement on purely aesthetic grounds where, in its judgment, such disapproval is required to protect the continuity of design or values of the neighborhood and of other homeowners, or to preserve the serenity and natural beauty of any surroundings. Prior judgments regarding such matters of design or aesthetics shall not be deemed binding upon the Architectural Control Committee if such Committee feels that the repetition of such matters will have an adverse effect on the properties.

Section 4. Function of the Architectural Control Committee. The Committee shall function as the Page 38 representative of the owners for the purposes herein set forth as well as for all purposes consistent with the creation and preservation of a first class development. No improvement, as that term is defined in Article I of this Declaration, shall be erected, constructed, placed, altered (either by addition or deletion), maintained or permitted to remain on any portion of The Properties until plans and specifications, in such form and detail as the Committee may deem necessary, shall have been submitted to and approved in writing by such Committee. The Architectural Control Committee shall have the power to employ professional consultants and professional home owners management firms to assist it in discharging its duties. The decision of the Architectural Control Committee shall be final, conclusive, and binding upon the applicant.

<u>Section 5.</u> Procedures of the Architectural Control <u>Committee</u>. The Committee may establish and publish from time to time reasonable administrative procedures and separate building guidelines covering residential and non-residential Improvements.

Section 6. Indemnity. The Association shall at all times indemnify and hold the committee and the committee members harmless from any and all liability associated with any and all claims or damages of every kind arising out of the actions, or omissions to act, of the committee and/or its Page 39 members. The committee and its members shall be shown as an additional insured on the Association's general liability insurance policy.

# ARTICLE IX.

# SUBMITTAL AND APPROVAL PROCESS

Section 1. Design Submittal. The Owner must submit a design plan, which must adequately reflect to the Committee the true design quality of the proposed work. Final plans and specifications shall be submitted in complete form in duplicate and shall include a floor plan and all elevations of any proposed structure(s) and improvement(s) (including fences, walls, sign, pools, pool buildings, driveway design, motor courts, etc.), roof height, specification of materials, All measurements and colors, textures and shapes. dimensions, both interior and exterior, must be shown. (1/4"-1' minimum) Description of materials and finishes must be clearly indicated. The design plan shall include a plat of the owner's lot which shall specify the location of the improvements upon the lot.

Section 2. Basis of Approval. Approval of preliminary design plans and final plans and specifications shall be based upon the following:

(a) The architectural and structural integrity ofPage | 40

the design.

- (b) Harmony and conformity of the design with the surroundings both natural and built.
- (c) Adequacy of the design to conditions of the site.
- (d) Relation of finished grades and elevations to neighboring sites.
- (e) Conformity to specific and general intent of the Protective Covenants covering the subdivision of which the Lot in question forms a part.
- (f) Relation of improvements to improvements on neighboring sites.
- (g) Protecting the view from lots whose location provides distant views.
- (h) Central and elevated location of dwellings upon each lot.
- (i) Preliminary plans shall be submitted and approved by the Committee prior to proceeding with final plans and specifications. The preliminary plans shall include a section depicting the finished floor elevation relative to existing and finished grades within 10 feet beyond the front, side, and the back of the residence.

Section 3. Variances. Upon submission of a written request for same, the Architectural Control Committee may, from time to time, in its sole discretion, permit Owners to construct, erect, or install Improvements which are in variance from the covenants, restrictions, or architectural Page 41

standards and setbacks which are provided in this Declaration or the applicable Protective Covenants or those which may be promulgated in the future. In any case, however, such variances must, in the Committee's sole discretion, blend effectively with the general architectural style and design of the community and must not detrimentally affect the integrity of The Properties nor harmony with the natural surroundings. No member of the Committee shall be liable to any owner for claims, causes of action or damages arising out of the grant of any variance to an Owner. Each request for a variance submitted hereunder shall be reviewed separately and apart from other such requests and the grant of a variance to any Owner shall not constitute a waiver of the Committee's right to strictly enforce the Covenants, Restrictions and architectural standards provided hereunder, against any other owner.

Section 4. Issuance of a Building Permit. Upon approval of final submittals, a building permit will be issued and construction may begin. All such permits must be prominently displayed at the job site and covered with clear plastic to prevent weathering. The issuance and acceptance of the building permit assures that:

(a) Construction of an approved improvement will be completed within nine months from start of construction.

(b) Construction will be in accordance with approved plans.

(c) Any exterior changes after final approval of plans by the Architectural Control Committee must be approved in writing by the Committee prior to Construction of those changes.

(d) Regular inspections may be made by a representative of the Committee.

Section 5. Failure of the Committee to Act. If the Architectural Control Committee fails to approve or to disapprove either the preliminary design plans or the final plans and specifications or to reject them as being inadequate within thirty (30) days after submittal thereof, it shall be conclusively presumed that such Committee has approved such preliminary design plan such final plans and or specifications. If preliminary design plans or final plans and specifications are not sufficiently complete or are otherwise inadequate, the Architectural Control Committee may reject them as being inadequate or may approve or disapprove part, conditionally or unconditionally, and reject the balance.

Section 6. Limitation of Liability. Neither the Declarant, the Association, the Architectural Control Committee, nor any of the members of such Committee shall be liable in damages or otherwise to anyone submitting plans and specifications for approval or to any owner of land affected Page 43

.

by this Declaration by reason of mistake of judgment, negligence, or nonfeasance arising out of or in connection with the approval or disapproval or failure to approve or to disapprove any plans and specifications.

# ARTICLE X.

# REMEDIES FOR VIOLATIONS, AMENDMENTS TERMS, AND MISCELLANEOUS PROVISIONS

# ENFORCEMENT

These Covenants, Restrictions, Easements, Reservations, Terms, and Conditions shall run with the land and shall be binding on all parties and all persons claiming under them.

Enforcement of these Covenants, Restrictions, Easements, Reservations, Terms, and Conditions may be by proceedings at law or in equity against any person or persons violating or attempting to violate any covenant, either to restrain violation or to recover damages. Either the undersigned Developer, or any successor in title to the undersigned Developer, or any owner of any property affected hereby may institute such proceedings.

# ARTICLE XI.

#### NONJUDICIAL FORECLOSURE

Section 1. To secure the payment of maintenance assessments and to ensure compliance with the applicable covenants, conditions, restrictions and easements set forth herein, each Owner, upon acceptance of his or her deed to a Page 44 Lot governed by this Declaration conveys the Lot to the Trustee hereinafter named, in trust, for so long as these covenants, conditions, restrictions and easements shall remain in effect, such conveyance operating as a Special Deed of Trust. If an Owner fails to tender payment of maintenance assessments or reimbursements when due, or if an owner fails to perform any of the Obligations under or maintain any condition required by this Declaration, the Association may perform those obligations, advance whatever funds may be required, and then be reimbursed by the Owner on demand for any sums so advanced, including attorney's fees, plue interest on those sump from the dates of payment at the highest legal rate permitted by law for the Owner. The sum to be reimbursed shall be secured by this Special Deed of Trust.

Section 2. If the Owner fails on demand to reimburse the Association for the sums advanced or for the assessments owed, and such failure continues after the Association gives the owner notice of the failure and the time within which it must be cured, as may be required by law or by written agreement, then the Association, as the Beneficiary of this Special Deed of Trust, may:

(a) Request the Trustee appointed herein, or his successor, to foreclose the llens created herein, in whichPage 45

case the Association shall give notice of the foreclosure sale as provided by Section 51.002 et. seq. of the Texas Property Code then in effect or any successor statute thereto; and

(b) Purchase the Lot at any foreclosure sale by offering the highest bid and then have the bid credited to the reimbursement or satisfaction of the outstanding indebtedness owed to the Association.

Section 3. If requested by the Association to foreclose this lien, the Trustee shall:

(a) Either personally or by agent give notice of the foreclosure sale as required by, Section 51.002 et. seq. of the Texas Property Code then in effect or any successor statute thereto;

(b) Sell and convey the Lot to the highest bidder for cash with a general warranty binding the Owner, subject to prior liens and to other exceptions to conveyance and warranty; and

(c) From the proceeds of the sale, pay, in this order:

- expenses of foreclosure, including a commission to Trustee of five percent (5%) of the successful bid;
- (2) to the Association, the full amount advanced, attorney's fees, and other charges due and

## Page | 46

unpaid;

(3) any amounts required by law to be paid before payment to the owner; and

(4) to the Owner, any remaining balance.

Section 4. A Trustee is appointed for the purpose of enforcing the covenants, conditions and restrictions imposed by this Declaration, and also for the collection of maintenance assessments. The Association, as Beneficiary, may appoint a Trustee, and substitute or successor trustee, succeeding to all rights and responsibilities of the Trustee by filing an appropriate designation of trustee among the Official Public Records of Kerr County, Texas.

<u>Section 5.</u> From and after any such foreclosure, the occupants of such Lot shall be required to pay a reasonable rent for the use of such Lot and such occupancy shall constitute a tenancy-at-sufferance. The purchaser at such foreclosure shall be entitled to the appointment of a receiver to collect such rents and, further, shall be entitled to sue for recovery of possession of such Lot by forcible detainer without further notice.

<u>Section 6</u>. It is the intent of the provisions of this Section to comply with the provisions of Texas Property Code Section 51.002 as may be amended hereafter, and, which amendment is applicable hereto. The President of the Page | 47 Association, acting without joinder of any Owner or mortgagee of any owner, may, by amendment to this Declaration filed in the office of the County Clerk of Kerr County, Texas, amend the provisions hereof so as to comply with said amendments to Section 51.002.

# ARTICLE XII.

### AMENDMENT

These Covenants, Restrictions, Easements, Reservations, a) Terms and Conditions may be altered, amended, or repealed at any time by filing in the office of the Clerk of Kerr County, Texas, instrument setting forth such annulment, amendment  $\mathbf{or}$ an modification, executed by either the Developer or its assigns and/or successors in interest any time during which it owns of record lots in the Development subject to this Declaration or Declarant is an owner of adjacent properties which it intends or has intention to subdivide or, in the alternative, by the owner or owners of record as set forth on the records in the office of the Clerk of Kerr County, Texas at any time of the filing of such instruments by consent in writing of at least sixty-seven (67%) percent of the owners of lots subject to these restrictions.

b) Notwithstanding anything to the contrary, as long as Declarant retains an ownership interest in the property, Declarant shall have the right at any time, at its sole discretion and without any joinder or consent of any other party, to amend this Page 48 Declaration for the purposes of correcting any error, ambiguity or inconsistency appearing herein or for any reason whatsoever deemed necessary for the benefit of the overall development as determined by Declarant in the exercise of its sole judgment. Said amendment shall be effective upon filing of the instrument containing such amendment in the office of the County Clerk of Kerr County, Texas.

# ARTICLE XIII.

# INVALIDATION

Invalidation of any one of the provisions of this instrument by a Judgment or Order of a court of competent jurisdiction shall in no wise affect the validity of any of the other provisions which shall remain in full force and effect.

# ARTICLE XIV.

# DEVELOPER'S OBLIGATION(S)

In this instrument, certain easements and reservations of rights have been made in favor of the undersigned Developer. It is not the intention of the undersigned Developer in making these reservations and easements to create any positive obligations on the undersigned Developer insofar as building or maintaining roads, water systems, sewage systems, furnishing garbage disposal, beginning and prosecuting a lawsuit to enforce the provisions of this instrument, or of removing people, animals, plants, or things that become offensive and violate this instrument. Where a Page 49

1

positive obligation is not specifically set forth herein, none shall be interpreted as existing as it relates to the Developer.

# ARTICLE XV.

# TERM

The provisions of this Declaration shall run with the land and shall be binding on all parties and all persons claiming under them for a period of thirty (30) years from the date these Covenants are filed for record at the office of the Clerk of Kerr County, Toxas at which time said Covenants shall be automatically extended for successive periods of ten (10) years unless prior to the beginning of such ten (10) year period an instrument signed by the then owner(s) of at least sixty-seven (67%) percent of lots subject to this Declaration agreeing to terminate, amend, or modify these Restrictions shall have been recorded in the office of the Clerk of Kerr County, Texas.

### ARTICLE XVI.

## GOVERNMENTAL REGULATIONS

The property herein described and lots subdivided therefrom, in addition to being subject to this Declaration, are conveyed subject to all present and future rules, regulations, and resolutions of the County of Kerr, State of Texas, if any, relative to zoning and the construction and erection of any buildings or other improvements thereon.

# ARTICLE XVII.

# NOTICES

Any notice required to be sent to any member or owner under the provisions of the Declaration shall be deemed to have been properly sent when mailed, postpaid, to the last known address of the person who appears as a member or owner of record(s) of the Association at the time of such mailing.

# ARTICLE XVIII.

## ASSIGNMENT

The Developer may assign any and all rights and responsibilities it has under the terms of this Declaration.

### ARTICLE XIX.

# WAIVER AND LACHES

The obligation to abide by the provisions contained in this Declaration shall be deemed to be of a continuing and continual basis. Each and every day an owner allows a condition to exist on his or her Lot which is not in compliance with the requirements contained herein shall constitute a separate and individual violation hereof, and shall give rise to a new cause of action for such breach. The intended effect and express purpose of this provision shall be that every owner, by accepting title to a Lot, hereby the affirmative defenses of the statute of waives limitations, waiver and laches with respect to covenant Page [ 51

violations. Noncompliant conditions shall be allowed to exist on a Lot only upon the Owner obtaining a written variance in accordance with the applicable provisions herein. Failure of Declarant, the Association, the Committee, or of any Owner to enforce the terms of this Declaration shall in no event be deemed a waiver of the right to do so thereafter.

# ARTICLE XX.

## ENFORCEMENT

Declarant, its successors or assigns, the Association, its successors or assigns, or any Owner of any lot in the Subdivision, shall have the right to enforce, by proceedings at law or in equity, these restrictive covenants. Failure of Declarant or the Association to take any action upon any breach or default shall not be deemed a waiver of their right to take action upon any subsequent breach or default. Declarant, for itself, its successors or assigns, reserves the right to enforce these restrictive covenants, though it may have previously sold and conveyed all subdivided lots in Subdivision controlled by these covenants. The the reservation by Declarant or the Association of this right of enforcement shall not create a duty or obligation of any kind to enforce same, and neither Declarant nor the Association shall not be subjected to any claim, demand, or cause of

Page | 52

.....

action from any lot owner by virtue of not enforcing any restrictions herein contained.

The Association shall have the authority to employ selfhelp to enforce compliance with any provision of the Declaration. Upon the occurrence of a default or other violation of the Declaration, the Association may provide notice to the defaulting owner of the matter of noncompliance, the action necessary to cure the noncompliance, and a date by which the noncompliance shall be cured. In the event the owner fails to cure the matter of noncompliance within the required time, the Association may take action to cure the matter of noncompliance.

Notice of default or other violation of the Declaration and of the Association's intent to act pursuant to this provision shall be in the form and in the manner as required by Article XXXII. In the event of continuing noncompliance, a second notice, at least ten (10) days subsequent to the date of the mailing of the first notice, shall be sent to the noncomplying property owner. Not sooner than thirty-five (35) days after date of the mailing of the original notice, the Association may send notice to the noncomplying property owner of the Association's intent to act to cure the noncomplying condition. Such notice shall be sent by United

Page | 53

States Certified Mail, return receipt requested, and shall otherwise conform to Article XXXII of the Declaration. ĩn the event the noncomplying condition continues from and after ten (10) days from the date of the mailing of the Association's intent to act to remedy the noncomplying condition, the Association may commence actions to remedy the the noncomplying condition at the sole expense of noncomplying property owner. The Association may avail itself of all methods for recovery of funds expended as Declaration including nonjudicial provided under the foreclosure as provided in Article XXVIII, of the Covenants.

# ARTICLE XXI.

# SUPPLEMENTAL DECLARATIONS AND ANNEXATION

Developer/Declarant reserves the right to annex additional properties to the terms and conditions of these restrictions by the recordation of a Supplemental Declaration subjecting said properties to these Declarations,

IN WITNESS WHEREOF, the Declarant has hereunto set his hand and seal, or if corporate, has caused this instrument to be signed in its corporate name by its duly authorized officers and its seal To be hereunto affixed by authority of its Managers, the day and year first above written. TORTUGA RANCH LLC

By: SPRINGER, Member PETER

COUNTY OF Mechanica

I, MAMA MARKA , a Notary Public of the aforesaid state and county, do hereby certify that PETER SPRINGER, Member of TORTUGA RANCH LLC, a North Carolina Limited Liability Company, personally appeared before me this day and acknowledged the execution and sealing of the foregoing instrument as Manager on behalf of and as the act of the company referred to in this acknowledgment.

WITNESS my hand and Notarial Seal this  $3^{\circ}$  day of  $4^{\circ}$ .

My Commission expires:

10/3/22

MML ( Notary Public



# EXHIBIT "A"

#### METES AND BOUNDS

TRACT |

Boing 483,236 acres of land, more or less, situated in the County of Kerr, State of Texas, and in W. T. Crock Survey No. 62, Abstract No. 112, W. T. Crock Survey No. 63, Abstract No. 116, O. W. Brazcel Survey No. 392, Abstract 44, the B.S. & F. Survey No. 3, Abstract No. 66, the Casper Real Survey No. 4, Abstract No. 860, the Casper Real Survey No. 1589, Abstract No. 942, the U. M. Burney Survey No. 2551, Abstract No. 1891, the H. M. Burney Survey No. 1764, Abstract No. 880, and the Andrew B. Paris

Sorap Ello No. 15629, Abstract No. 2085, and being that same tract of land described in Special Warranty Deed recorded in Volume 1601, Page 57, Official Public Records, Kerr County, Texas, said 483:236 nores being more particularly described by metos and bounds as follows:

BEGINNING at a 1/2 lach fron rod found for the northwest countr of this 483.236 acros, same hoing the northeast comer of the Brad Singer 55 neres (Volume 1480, Page 101), and on the South Right-of-Way of P.M. 2771, same also being the beginning of a ourse to the right, and the FOINT OF BEGINNING;

THENCE along the South Right-of-Way of sold F.M. 2771, the following courses and distances;

With a curve to the right having a radius of 348.25 feet, and are length of 15.29 feet, a delta angle of 02 degrees 30 minutes 56 seconds , a chard bearing of North 69 degrees 51 minutes 05 seconds Bast, and chord length of 15.29 feet to a Type-1 TxDOT Monument found for an angle comer of this 483,236 acres;

North 69 degrees 43 minutes 15 seconds East (called North 70 degrees 30 minutes 00 accords East), a distance of 2463.92 feet (called 2464.21 feet) to a Type-I TxDOT Monument found for an angle point of this \$33,236 acres, same being the beginning of a ourys to the right;

With a curve to the right having a radius of 905.37 feet, and are length of 646.16 feet, a delta angle of 40 degrees 53 minutes 31 seconds, a shord bearing of South 89 degrees 48 minutes 04 seconds Bast, and shord length of 632.53 foot to a Type-1 TxDOT Monument found for an angle corner of this 483.236 acres;

South 69 degrees 22 minutes 36 seconds East (called South 68 degrees 41 minutes 00 seconds East), a distance of 215.62 feet (called 215.36 feet) to a Type-1 TXDOT Monument found for an angle corner of this 483,236 acres, same being the beginning of a curve to the left;

With a curve to the left having a radius of 623.69 feet, and are longth of 501.43 feet, a doits angle of 46 degrees 03 minutes 53 seconds , a chord bearing of North 88 degrees 28 minutes 31 seconds East, and chord longth of 488.04 feet to a cedar fonce post found for the northnest corner of this 483.236 nores, same being the northwest corner of the Keyin Sutherlin 191,095 sores, and on the West bank of Turtle Creck;

THENCE along the lines common to this 483.236 acres, and said Sutheritin 191.095 acres, the following courses and distances;

With the West bank of said Turtle Creek, South 31 degrees 25 minutes 20 seconds East (called South 29 degroes 54 minutes 00 seconds East), a distance of 215.85 foot (called 217.45 fact) to a point for an angle corner of this 489.236;

South 33 degrees 04 minutes 17 accords West (called South 33 degrees 26 minutes 00 seconds West), at a distance of 39.87 feet pass a order fence post found for witness, and continuing a total distance of 1118.74 feet to a 4 inch metal feace post found for an angle corner of this 483,236 acres;

South 41 degrees 48 minutes 39 seconds West (called South 42 degrees 10 minutes 60 seconds West), a distance of 90.84 feet to a 4 ipch metal fonce past found for an angle corner of this 483.236 acres;

South 27 degrees 59 minutes 26 seconds West (called South 28 degrees 36 minutes 00 seconds Wost), a distance of 245.66 feel (celled 246.53 feet) to a d inch metal force post found for an angle comer of this 483.236 seres;

North 29 degrees 27 minutes 28 seconds West (called North 28 degrees 45 minutes 00 seconds West), a distance of 449.33 feet (called 451.69 feet) to a 4 inch metal fence post found for an angle corner of this 483.236 scres;

W:\Word\Metos and Bounds\108703T1.doc

Page 1 of 3

2

North 33 degrees 54 minutes 32 seconds West, (called North 34 degrees 33 minutes 00 seconds West), a distance of 68,59 feet (called 75,74 feet) to a 4 inch metal feace post found for an angle corner of this 483,236 acres;

North 48 degrees 42 minutes 48 seconds West (called North 48 degrees 04 minutes 06 seconds West), a distance of 590.09 feet (called 582.82 feet) to a 4 inch metal feace post found for an angle corner of this 483.236 acres;

Month 65 degrees 15 minutes 07 seconds West (called North 65 degrees 32 minutes 00 seconds West), a distance of 170.86 fact (called 171.70 feet) to 24 fact matal feace post found for an angle corner of this 483.236 acres;

South 45 degrees 58 minutes 52 speends West (called South 46 degrees 49 minutes 00 seconds West), a distance of 598,45 feet to a point for as angle corner of this 483,236 garas, from which the cepter of a "T" post least South 51 degrees 26 minutes 44 seconds Best, a distance of 1.43 feet,

South 45 degrees 04 minutes 58 seconds West (called South 45 degrees 35 minutes 00 seconds West), a distance of 528.36 feet (called 526.72 feet) to a 4-inch metal fence post found for an angle corner of this 433.236 acres;

South 39 degrees 28 minutes 00 seconds West (called South 39 degrees 58 minutes 00 seconds West), a distance of 229,30 feet to a 4 inch metal fence post found for an angle comer of this 480,226 ecros;

South 47 degrees 22 minutes 06 seconds West (called South 48 degrees 10 minutes 00 seconds West), a distance of 678,72 feet (called 678,48 feet) to a 4 inch motel fence post found for an interior corner of this 483,236 serve;

South 44 degrees 10 minutes 28 seconds Bast (called South 43 degrees 25 minutes 00 seconds Bast), a distance of 2169.34 feat (called 2165.42 feet) to a 1/2 inch iron red found for Bast corner of this 483.236 seres, same being the northwest corner of Tract 3 (surveyed this same date);

THENCE along the lines common to this 483.236 acres, and said Tract 3, the following nurres and distances;

South 22 degrees 50 minutes 33 seconds West (called South 23 degrees 22 minutes 00 seconds West), a distance of 1007.95 feet (called 1006.27 feet) to a 4 inch metal fence past found for an interior corner of this 483.236 seros;

South 01 degrees 06 minutes 41 seconds East (called South 00 degrees 34 minutes 60 seconds West), a distance of 103.11 feet (called 103.96 feet) to a 1 inch steel red found for an angle corner of this 483.236 acres, some being the southwest corner of eak Tract 3, and the northwest corner of the Spaulding-Flubble Management Trust 241.94 acres (Decement No. 11003035);

THENCE slong the lines common to this 483.236 pores, and said Spoulding-Hubble 241.94 seres, the following courses and distances;

South 00 degrees 08 minutes 59 seconds West (called South 00 degrees 34 minutes 00 seconds West), a distance of 1419.58 feet (called 1421.48 feet) to a 1/2 both fron rod found for an angle contex of this 4#3,236 acres;

South 00 degrees 10 minutes 07 seconds West (called South 00 degrees 50 minutes 00 seconds West), a distance of 3203.64 feet (called 3204.42 feet) to a 1/2 inch iron rod found for the southeast corner of this 483.236 seres, same being the northeast corner of the Richard Brown 250 seres (Volume 1480, Page 85);

TEENCE along the lines common to this 483,236 acros, and sold Brown 250 acros, the following contrast and distances;

South 79 degrees 31 minutes 09 seconds West (called South 80 degrees 10 minutes 00 seconds West), a distance of \$78,50 foot (called 577,15 feet) to a 1/2 luch from red found for an interior corner of this 483,336 acres;

Wi\Word\Mates and Bounds\108703T1.doc

Page 2 of 3

South 25 degrees 27 minutes 48 seconds West (called South 26 degrees 07 minutes 00 seconds West), a distance of 515.69 feet to a point for an angle conter of this 483.236 acres, from which the conter of a 4 holt force past beers South 81 degrees 35 minutes 35 seconds East, a distance of 0.58 feet;

South \$1 degrees 36 minutes 49 seconds West (called South \$2 degrees 16 minutes 00 seconds West), a distance of 1231.03 feet (called 1231.89 feet) to a 4 inch metal feace past found for the southwest corner of this 483,236 neres, same being the southeest corner of the High Rafter Partners, LTD, 207.34 acres (Document No. 1104)68);

THENCH along the lines common to this 482.236 acres, and cald High Rather 207.34 acros, the following courses and distances;

North 29 degrees 45 minutes 30 seconds West (called North 29 degrees 06 minutes 00 seconds West), a distance of 2747.31 fast (called 2747.68 feet) to a 4 lach metal fonce post found for an angle corner of this 483.236 seres;

North 52 degrees 02 minutes 21 seconds East (called North 52 degrees 42 minutes 00 seconds East), a distance of 1607.16 feet (called 1607.74 feet) to a 1/2 inch ince rod found for an interior corner of this 483.236 acres;

North 09 degrees 09 minutes 38 seconds East (called North 09 degrees 49 minutes 60 seconds East), a distance of 2974.60 feet to a 1/2 inch iron rad found for an interior corner of this 483.236 acres, same being the northeast corner of said High Rafter 207.34 acres, and the southeast corner of said Risinger 55 acres;

THENCE along the lines common to this 483.236 acres, and taid Risinger 55 acres, the following courses and distances;

North 32 degrees 40 minutes 54 seconds West (called North 32 degrees 02 minutes 00 seconds West), a distance of 1110.48 feet to a 1/2 inch iron red found for an angle corner of this 483.236 acres;

North 14 degrees 03 minutes 40 seconds West (called North 13 degrees 24 minutes 00 seconds West), a distance of 770.21 feet to a 1/2 inch iron rod found for an angle corner of this 483.236 acres;

North 44 degrees 30 minutes 10 seconds East (aslied North 45 degrees 08 minutes 00 seconds East), a distance of 431.43 feet to a 1/2 moh iron rod found for an angle corner of this 483,236 seres;

North 23 degrees 06 minutes 22 seconds Set (called North 23 degrees 44 minutes 00 seconds Hast), a distance of \$66.03 (but to the POINT OF BEGINNING, and containing 483.236 acres of land, more or lass.

I hereby couldy that these field notes were prepared from an actual survey made on the ground onder my supervision and are true and correct to the best of my knowledge and bellef. A survey plat of the above described tract prepared this day is hereby attached to and made a part hereof. Bearings shown hereon are based on actual GPS Observations, Texas State Plane Coordinates, South Central Zone, Grid.

Mark J. Ewald Registered Professional Land Surveyor Toxas Registration No. 5095 August 9, 2021



W:\Word\Mates and Bounds\108703T1.doc

# EXHIBIT "A"

#### METES AND BOUNDS

Tract 2

Being 1.887 acres of land, more or loss, situated in the County of Kerr, State of Texas, end in W. T. Crook Survey No. 52, Abstract No. 112, W. T. Crook Survey No. 53, Abstract No. 116 and being that same tract of land described in Special Warranty Deed recorded in Yolume 1601, Page 57, Official Public Records, Kory County, Toxas, said 1.887 acres being more perticularly described by rootes and bounds as follows:

BEGINNING at a 1/2 Inch iron yod found for the East corner of this 1.227 ocres, same being the an the South line of the Patrick Olders Tract (Volume 207, Page 530), and on the North Right-of-Way of P.M. 2771, same also haing the beginning of a surve to the right, and on the South Bank of Tracto Creek, same also helng the POINT OF BROUNNING;

# THENCE slong the North Right-of-Way of said F.M. 2771, the following coveres and distances;

With said converto the right having a radius of \$23.69 feet, and are length of 366,58 feet, a doin. angle of 40 degrees 06 minutes 23 seconds, a chord bearing of North 89 degrees 22 minutes 05 sccoods West, and cherd length of 359.14 feet to a Type-1 TxDOT Monument found for an angle corner of this 1.887 agres;

North 69 dogrees 25 minutes 17 seconds West (called Marth 68 dogrees 4), minutes 00 seconds West), a distance of 217.25 feet (called 217.36 feet) to a Type-1 TxDOT Monument found for an angle corner of this 1.827 acres, same being the beginning of a curve to lhe left;

With said curve to the left having a radius of 1005,37 first, and are length of 379,21 fact, a delta origin of 21 dograes 36 minutes 41 seconds, a shorid bearing of North 80 dograes 31 minutes 14 seconds West, and chord length of 376.97 fact to a 1/2 inch iron and found for the West corner of this 1.887 neres, same boing on the Soult fine of said Olfors Truct, and the South bank of said Turlis Creek;

THENCE along the lines common to this 1.887 seres, told Offers Tract and the South bank of said Turks Creek, the following courses and distances;

North 77 dogrees [1 minutes 00 seconds East (colled North 78 degrees 26 minutes 00 seconds Rast), a distance of 236.07 foot (called 235.66 fact) in = 1/2 lock from red found for an angle corner. of this J.887 noros;

North 45 degrees 09 minister 23 seconds Gast (called North 45 degrees 43 minutes 00 seconds East), a.distance of 35.27 feet (called 35.00 feet) to a 1/2 inch from rod found for an angle corner of this 1.887 acros:

Sciell, #2 degrees d'I mining II sceonds East (called South &1 degrees 27 minutes 00 seconds East), a distance of 170,70 feat (called 170.80 feat) to a 1/2 mah iron, rod found for an angle owner of this 1.887 acres;

South 72 degrees 18 minutes 4) seconds East (called South 71 degrees 32 minutes 0) seconds East), a distance of 49.32 feet (called 49.20 feet) to a 1/2 lach iron rad found for an angle comer of this 1,487 acres,

South 67 degrees 50 minutes \$1, seconds Bast (called South 67 degrees 10 minutes 60 seconds East), a distance of 299.99 feet (called 300.00 feet) to a 1/2 inch iron red found for an angle corner of this 1.827 acres;

North 32 degrees 45 minutes 18 seconds East (called North 12 degrees 43 minutes 00 geoonds East), a distance of 8.81 feet to a 1/2 mot iron red found for an angle somer of this 1.887 acres;

South 57 degrees 19 minutes 57 seconds East (called South 56 degrees 40 minutes 00 seconds East), a distance of 198,73 feet to the POINT OF BEGINNING, and containing 1.387 acres of land, more or less.

I hereby certify that these field notes were propared from an actual survey made on the ground andee my supervision and are true and correct to the best of my knowledge and bellet. A survey plat of the above detectived tract propared this day is hereby attached to and made a part hereof. Bearings shown hereon are based on actual GPS Observations, Texas State Fismo Coordinates, South Could be a could Central Zone, Grid.

an W left.

Marit J. Ewald Registered Professional Land Surveyor Taxas Registration No. 5095 August 9, 2021



WeiWord Meter and Bounds 110870312.doc

Page 1 of 1

# EXHIBIT "A"

#### METES AND BOUNDS

Tract 3

Being 63,978 acres of land, more or less, simuled in the County of Kerr, Sinke of Yexas, and in W. T. Crook. Survey No. 61, Abstruct No. 111, and Orace MoBryde Scrap File No. 15620, Abstract No. 2024, and being that some trace of land described in Warranty Deck recorded in Volume 1657, Page 459, Official Public Records, Kerr County, Texas, and 68.978 acres being more particularly described by motes and bounds as follows:

BEGINNING at a 1/2 inch iron rod found for the northeast corner of this 68.978 acres, same baing the southeast corner of the Kerryllic RV Park, LLC (7.32 acres (Dacament No, 1908468), and on the West Right-of-Way of State Highway No. 173, same also being the POINT OF BEGINNING;

THENCIE along the West Right-of-Way of sold State Highway Mo. 123, the following courses and distances;

South 28 degrees 39 minutes 49 seconds West (called South 29 degrees 38 minutes 00 seconds West), a distance of 58.18 feet (called 58.12 feet) to a Type-1 TxDOT Menument found for an angle corner of this 68.978 acres;

South 24 degrees 22 minutes 39 seconds West (called South 25 degrees 01 minutes 23 seconds West), a distance of 200.52 feet (called 200.51 feet) to a Type-1 TxDOT Monument found for an angle corner of this 68.978 acres;

South 28 degrees 36 minutes 26 seconds West (called South 29 degrees 14 minutes 53 seconds West), et a distance of 423.86 feet pass a Type-1 TxDOT Monument found for witness, and continuing a total distance of 606.61 feet to a 1/2 inch from rod found for an angle corner of this 68.978 acres;

South 17 degrees 04 minuton 59 seconds West (called South 17 degrees 38 minutes 33 seconds West), a distance of 363.16 fact (called 363.05 fact) to a 6 hold codur fence post found for an angle comer of this 68.978 serves;

South 07 degrees 57 minutes 51 seconds West (called South 08 degrees 40 minutes 02 seconds West), a distance of 343.63 feet (called 343.71 feet) to a Type-1 TxDOT Monument found for an angle corner of this 68.978 seces;

South 00 dugrees 26 minutes 57 seconds West (called South 01 degrees 03 minutes 51 seconds West), a distance of 218.22 feet to a Type-1 TXDOT Monument found for an angle corner of this 68.978 seces;

South 03 degrees 00 minutes 51 seconds West (called South 03 degrees 34 minutes 53 seconds West), a distance of 1 &6.47 feet (called 186.72 feet) to a 6 inch codar fence post found for the southeast corner of this 65.978 series, same being the northeast corner of the Spoulding-Hubble Management Trust 241.94 acres;

THENCE slong the lines common to this 58.978 scree, and said Spaulding-Mubble 241.94 acros, lite following courses and distances;

North 61 degrees 25 minutes 58 seconds West (called North 60 degrees 45 minutes 43 seconds West), a distance of 597.52 flat (called 597.93 feet) to a 4 inch matel fonce post found for an angle corner of this 68.978 seres;

North 58 degrees 37 minutes 26 seconds West (called North 58 degrees 00 minutes 20 accords West), a distance of 1634.93 feer (called 1634.93 feer) to a 1 inch steel red found for the southwest corner of this 68.978 sores, same being the northwest corner of sold Spaulding-Hubble 241.94 sores, and on the Bast line of Traci 1 (surveyed fills same date);

THENCE along the lines common to this 63.978 acres, and said Trant 1, the following courses and distances;

North 01 degrees 06 minutes 41 seconds West, a distance of 103.11 feet to a 4 inch metal fence post found for an angle correct of this 68.978 acres;

North 22 degrees 50 minutes 33 seconds East (called North 23 degrees 22 minutes 00 seconds East), a distance of 1007.95 feet (called 1084.63 feet) to a 1/2 inch iron rod forvod for the northwest corner of this 62.978 acres, same being the East corner of said Tract 1, and on the South line of the Kevin Sutherlin 191.095 acres (Volumo 1440, Page 165);

W:\Word\Mates and Bounds\108703T3.doc

Page 1 of 2

THENCE along the lines common to this 68,978 acres; and taid Sutherlin 191,095 acres, the following courses and distances;

South 44 degrees 26 minutes 12 seconds East (called South 44 degrees 04 minutes 24 seconds East), a distance of 434.01 feet (called 435.57 (cet) to a 1/2 inch iron red found for an interior corner of this 68.978 acres;

North 45 degrees 25 minutes 41 seconds East (called North 46 degrees 01 minutes 41 seconds . East), a distance of 278.28 feet (called 278.24 feet) to a 1/2 inch iron-pipe found for an ongle corner of this 68.978 seros, some being a southerly corner of said Sutherlin 191.095 agrees, and the southwest corner of said Kerrville R.V Park 17.32 agree;

TEDENCE along the line common to this 68.978 uores, and suid Kerrville RV Park 17.32 acres, South \$2 degrees 59 minutes 31 seconds East (called South \$2 degrees 21 minutes 20 suconds East), a distance of 1608.19 feet (called 1608.07 feet) to the POINT OF BEGINNING, and containing, 58.978 acres of lend, more or less.

I hereby tortify that these field notes were prepared from an actual survey made on the ground under my supervision and are tras and correct to this best of my knowledge and ballot. A survey platof the above described tract progared this day is hereby altoched to und made a part horeof. Bearings shown horeon are bosed on actual GPS Observations, Texas State Plane Coordinates, South Contral Zone, Grid.

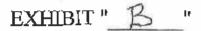
Mart

hiark J. Boyald Registered Professional Land Sarveyor Texas Registration No. 5095 August 9, 2021



WilWord Motes and Bounde 108703T3.doc

Page 2 of 2



# 24.96 ACRES

# BEING A 24.96 OF AN ACRE TRACT OF LAND, SITUATED IN KERR COUNTY, TEXAS BEING OUT OF THE W.T. CROOK SURVEY NO. 61, ABSTRACT NO. 111 AND BEING A PORTION OF A 554.101 ACRE TRACT OF LAND AS CONVEYED TO TORTUGA RANCH LLC AS RECORDED IN DOCUMENT #21-08857 OFFICIAL PUBLIC RECORDS OF KERR COUNTY, TEXAS, SAID TRACT OF LAND BEING MORE PARTICULARLY DESCRIBED AS FOLLOWS:

**BEGINNING** at a 6" fence post in the west right-of-way line of State Highway 173 for the northeast corner of a 241.94 acre tract of land conveyed to the Spaulding-Hubble Management Trust of record in Document #11003036 of the Official Public Records or Kerr County, Texas for the south corner of the 554.101 acre tract and this tract.

**THENCE**, with the southwest line of this tract and the 554.101 acre tract and the northeast line of the 241,94 acre tract the following two (2) calls;

- 1. North 61°25'58" West 597.52 feet to a 3" metal post found for an angle, and
- 2. North 58°37'26" West 769.37 feet to a point for the west corner of this tract.

**THENCE**, with the west and north line of this tract cutting across the 554.101 acre tract the following eight (8) calls;

- 1. North 17°55'54" East 753.98 feet to a point for the northwest corner of this tract,
- Curve to the left with a Radius of 615.00 feet, Length of 121.19 feet and a Delta of 11°17'24" to the end of said curve,
- South 71°46'24" East 182.91 feet to the beginning of a curve,
- Curve to the right with a Radius of 535.00 feet, Length of 64.36 feet and a Delta of 6°53'24" to the end of said curve,
- 5. South 64°52'48" East 102.26 feet to the beginning of a curve,
- Curve to the left with a Radius of 615.00 feet, Length of 317.35 feet and a Delta of 29°34'12" to a point of reverse curvature,
- Curve to the right with a Radius of 535.00 feet, Length of 298.61 feet and a Delta of 31°58'48" to the end of said curve, and
- 8. South 62°27'58" East 85.69 feet to a point in the west right-of-way line of State Highway 173 for the northeast corner of this tract.

**THENCE**, with the east line of this tract and the 554,101 acre tract and the west right-of-way line of State Highway 173 the following four (4) calls;

- 1. South 17°04'59" West 345.92 feet to a 6" cedar fence post for an angle,
- 2. South 07°58'17" West 343.69 feet to a TxDot concrete monument for an angle,
- 3. South 00°26'09" West 218.24 feet to a TxDot concrete monument for an angle, and
- South 03"00'54" West 186.41 feet to the POINT OF BEGINNING and containing 24.96 acres of fand.

# EXHIBIT "\_\_\_\_\_"

# 19,40 ACRES

# BEING A 19.40 OF AN ACRE TRACT OF LAND, SITUATED IN KERR COUNTY, TEXAS BEING OUT OF THE W.T. CROOK SURVEY NO. 61, ABSTRACT NO. 111 AND BEING A PORTION OF A 554.101 ACRE TRACT OF LAND AS CONVEYED TO TORTUGA RANCH LLC AS RECORDED IN DOCUMENT #21-08857 OFFICIAL PUBLIC RECORDS OF KERR COUNTY, TEXAS, SAID TRACT OF LAND BEING MORE PARTICULARLY DESCRIBED AS FOLLOWS:

**BEGINNING** at a ½" iron rod in the west right-of-way line of State Highway 173 for the southeast corner of a 17.32 acre tract of land conveyed to the Kerrvlile RV Park, LLC of record in Document #1908468 of the Official Public Records or Kerr County, Texas for the northeast corner of the 554.101 acre tract and this tract.

**THENCE**, with the east line of this tract and the 554.101 acre tract and the west right-of-way line of State Highway 173 the following three (3) calls;

- South 28°39'49" West 58.18 feet to a TxDol concrete monument for an angle,
- 2. South 24\*22'39" West 200.52 feet to a TxDot concrete monument for an angle, and
- 3. South 28°36'26" West 543.56 feet to a point for the south corner of this tract.

**THENCE**, with the south and west line of this tract cutting across the 554.101 acre tract the following nine (9) calls;

- 1. North 62°27'58" West 83.74 feet to a point for an angle,
- Curve to the left with a Radius of 615.00 feet, Length of 343.26 feet and a Delta of 31°58'48" to a point of reverse curvature,
- Curve to the right with a Radius of 535.00 feet, Length of 276.07 feet and a Delta of 29°34'12" to the end of said curve,
- North 64°52'48" West 102.26 feet to the beginning of a curve,
- Curve to the left with a Radius of 615.00 feet, Length of 73.99 feet and a Delta of 6°53'24" to the end of said curve
- 6. North 71°46'24" West 182.91 feet to the beginning of a curve,
- Curve to the right with a Radius of 535.00 feet, Length of 29.29 feet and a Delta of 3°08'24" to the end of said curve for the southwest corner of this tract,
- 8. North 21°21'51" East 62.81 feet to a point for an angle, and
- North 03°45'58" West 534.83 feet to a point in the south line of the 17.32 acre tract for the northwest corner of this tract.

**THENCE**, South 82°59'31" East 1431.28 feet with the north line of this tract and the 554.101 acre tract and the south line of the 17.32 acre tract to the **POINT OF BEGINNING** and containing 19.40 acres of land.

Filed by & Returned to: Kerr County Abstract & Title Co 712 Earl Garrett St Kerrville, TX 78028



the Official Public Records of Kerr County Texas. Jackle Dowdy County Clerk

- vine Rol Deputy