Land For Sale



Potential Development Opportunity



Property Highlights

For Sale ±142 Acres

- + Zoned A-1 Agriculture District
- + Utilities located at the SEC of the adjacent Windett Ridge neighborhood
- + Directly east of Route 47 providing easy access to the Village of Yorkville
- + Soil Productivity Index 130
- + Yorkville Community School District 115
- + Traffic Counts: 8,900 vehicles per day on Route 47 7,100 vehicles per day on Route 126


Site Aerial



+ Within a ¼ mile of recently built Yorkville Christian HS and Yorkville Middle School.

- + PIN Numbers: 05-10-300-001 & 05-15-100-001
- + Taxes: \$6,251
- + Asking Price: \$29,000/Acre
- + Please call for additional Information



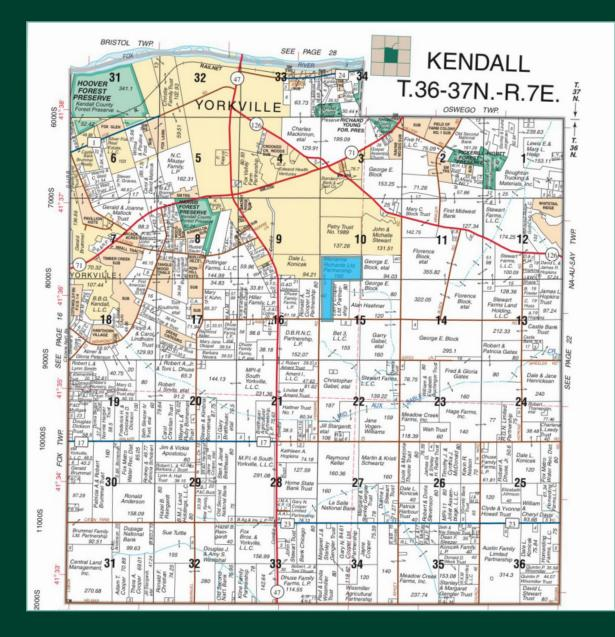




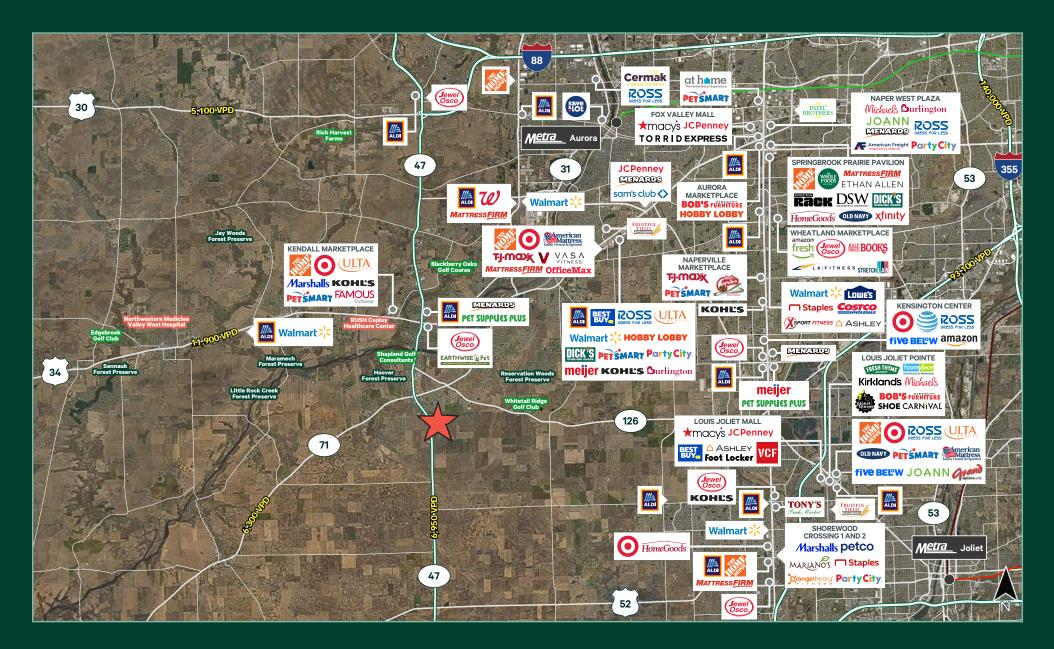


www.cbre.us/lsgoakbrook

SEQ of Route 47 and Route 126 Kendall County IL



CBRE



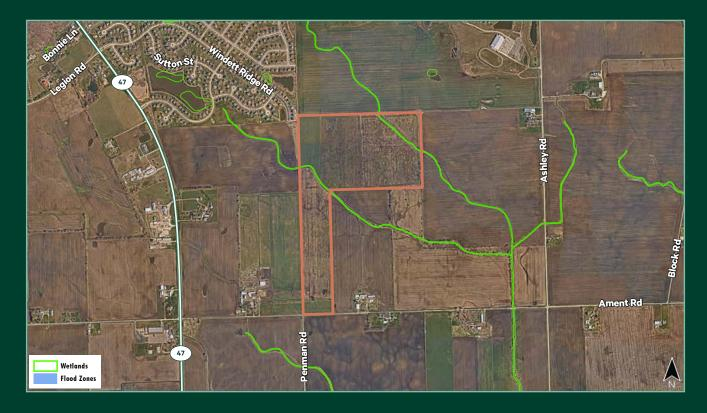


Demog	iran	hic	Sna	ns	hot
Demor	Jiap		JIIa	psi	ιοι

SEQ of Route 47 and Route 126 Kendall County IL

	1 MILE	3 MILES	5 MILES
Population	4,340	18,284	35,900
Households	1,586	6,527	12,035
Average Household Income	\$111,263	\$122,013	\$123,621
Average Housing Value	\$308,106	\$312,038	\$296,657

Floodplains / Wetlands







Contact Us

Dave Erickson

Vice President +1 630 573 1280 david.erickson@cbre.com

© 2024 CBRE, Inc. All rights reserved. This information has been obtained from sources believed reliable, but has not been verified for accuracy or completeness. You should conduct a careful, independent investigation of the property and verify all information. Any reliance on this information is solely at your own risk. CBRE and the CBRE logo are service marks of CBRE, Inc. All other marks displayed on this document are the property of their respective owners, and the use of such logos does not imply any affiliation with or endorsement of CBRE. Photos herein are the property of their respective owners. Use of these images without the express written consent of the owner is prohibited.

