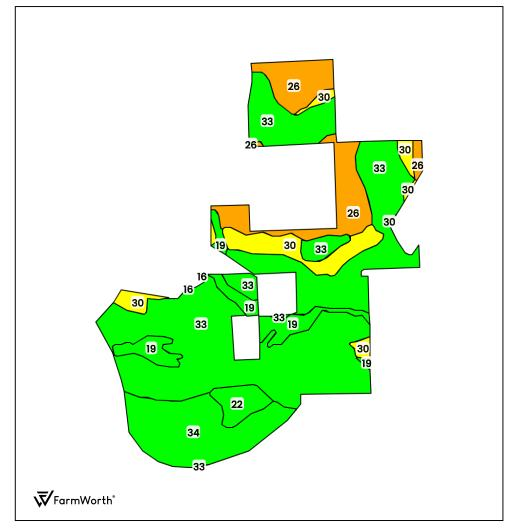
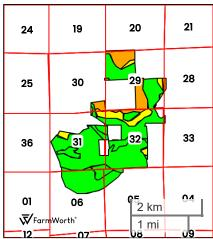


OPTIMUM CLOWERS LLC (1344.05 AC TOTAL, 0 AC TILLABLE)


TOTAL SOILS





County: Lincoln County, AR

Location: 32-7S-7W
Township: Bartholomew
Acres: 1344.05
Date: 01/05/2025



Field borders obtained from Farm Service Agency as of 2008

FarmWorth, LLC makes no representations or warranties, express or implied, as to the accuracy of any information, data, numerical values, boundaries, or any other information generated through the use of FarmWorth.com. User is solely responsible for independently investigating and determining all information provided through FarmWorth.com prior to use and waives any and all claims against FarmWorth, LLC for any inaccuracies or inconsistencies in the information and/or data.

Code	Description	Acres	% of field	Overall NCCPI	Soil Class (Irr)	Soil Class (Non-Irr)	Drainage Class
33 🔲	Rilla silt loam, 0 to 1 percent slopes	764.92	56.91 %	85	-	2	Well drained
34	Rilla silt loam, 1 to 3 percent slopes	180.49	13.43 %	85	-	2	Well drained
26 🔲	Perry clay, 0 to 1 percent slopes	165.84	12.34 %	47	-	3	Poorly drained
30 🔲	Portland clay, 0 to 1 percent slopes	109.19	8.12 %	56	-	3	Somewhat poorly drained
19	Hebert silt loam, 0 to 1 percent slopes	84.75	6.31 %	85	-	2	Somewhat poorly drained
22	McGehee silt loam, 0 to 1 percent slopes	36.40	2.71 %	72	-	2	Somewhat poorly drained
16 🔲	Grenada silt loam, 3 to 8 percent slopes	2.46	0.18 %	57	3	3	Moderately well drained
			Average:	77.6			

Soils data provided by USDA and NRCS.