



# **Scheer Family Farm Trust Tracts 1-3**

Franklin County Missouri 239 Acres



### **Peoples Land Company**

113 East Highway 151 Leonard, MO 63451 660-651-6501

#### Comments

Thank you for your interest in the Scheer Family Farm Trust Land Auction. If you have any questions, please feel free to reach out to me directly at 660-676-1479. -Scott Gander



#### Overview



Franklin, MO • Township: Boeuf Locations: 07-45N-3W, 12-45N-4W





### Overview 239.34 acres, 4 selections



Franklin, MO • Township: Boeuf • Location: 07-45N-3W

Type: Custom Boundary

Type: Custom Boundary



**Acres** 82.60

**Lat. Long.** 38.6711, -91.3128

Franklin, MO • Township: Boeuf • Location: 07-45N-3W



**Acres** 70.32

Lat. Long. 38.6680, -91.3127



### Overview 239.34 acres, 4 selections



Franklin, MO • Township: Boeuf • Location: 07-45N-3W Type: Custom Boundary



**Acres** 83.96

Lat. Long. 38.6713, -91.3013

Franklin, MO • Township: Boeuf • Location: 12-45N-4W Type: Custom Boundary



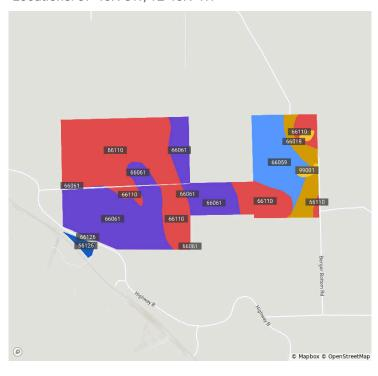
Acres 2.46 Lat. Long. 38.6659, -91.3156



#### Soils



Franklin, MO • Township: Boeuf Locations: 07-45N-3W, 12-45N-4W 239.34 acres, 4 selections





0 100

56.7 / 100 NCCPI

	Code	Soil Description	Acres		Non-IRR Class	IRR Class	NCCPI
•	66110	SansDessein silty clay, 0 to 2 percent slopes, occasionally flooded	108.2	45.2%	3w	_	45.8
•	66061	Peers-Lowmo-SansDessein complex, 0 to 2 percent slopes, occasionally flooded	81.7	34.1%	3w	_	65.7
•	66059	Peers silty clay loam, 0 to 2 percent slopes, occasionally flooded	30.4	12.7%	2w	_	76.4
•	66019	Lowmo silt loam, 0 to 2 percent slopes, occasionally flooded	13.6	5.7%	2w	_	63.8
•	99001	Water	3.0	1.2%	_	_	0.0
•	66126	Haynie-Treloar-Blake complex, 0 to 2 percent slopes, frequently flooded	2.5	1.0%	5w	_	20.0

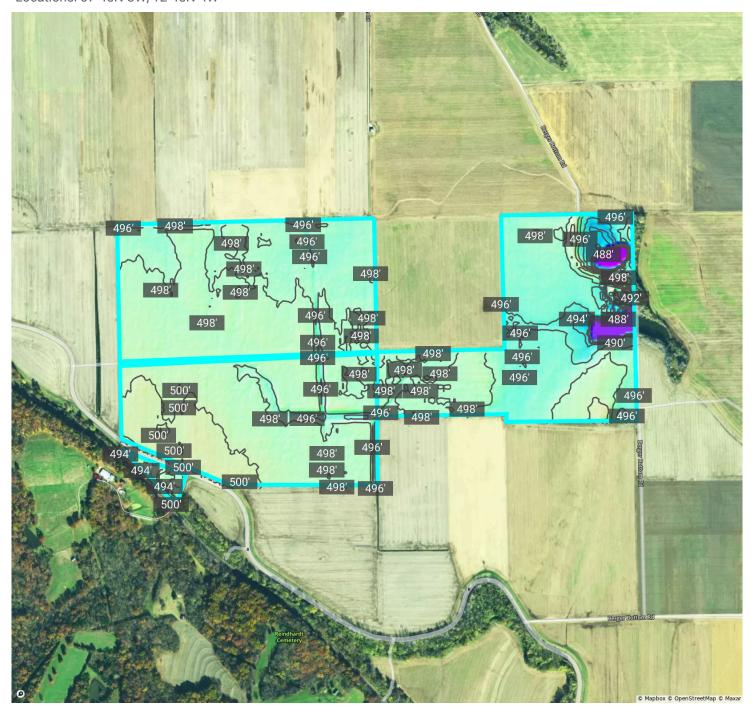


#### Elevation



Franklin, MO • Township: Boeuf Locations: 07-45N-3W, 12-45N-4W

239.34 acres, 4 selections



486.6 ft 508.8 ft

Source: USGS 3 Meter Dem Interval: 2.0 ft Range: 22.2 ft Min: 486.6 Max: 508.8



Peoples Land Company • January 27, 2025 Elevation • Page 6

### **Crop History**



Franklin, MO • Township: Boeuf Locations: 07-45N-3W, 12-45N-4W

239.34 acres, 4 selections

#### 2023



2022



2021



2020



2019



2018





### **Crop History**



Franklin, MO • Township: Boeuf Locations: 07-45N-3W, 12-45N-4W

All Selections			0	0	0	0	0
	Crop	2023	2022	2021	2020	2019	2018
	Corn	62.7%	65.8%	48.4%	66.0%	30.0%	25.9%
	Soybeans	31.5%	28.2%	45.7%	27.3%	58.9%	68.0%
	Other	4.2%	4.3%	4.4%	4.1%	4.4%	4.0%
	Developed/Open Space	1.5%	1.7%	1.5%	2.2%	2.1%	2.1%
	Fallow/Idle Cropland	0.0%	0.0%	0.0%	0.5%	4.6%	0.0%



### **Vegetation Index (NDVI)**




Franklin, MO • Township: Boeuf Locations: 07-45N-3W, 12-45N-4W

239.34 acres, 4 selections

#### 2024



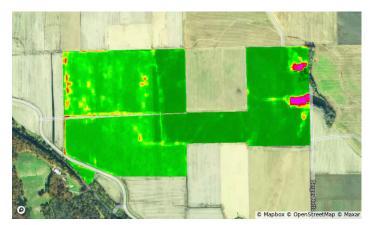
2023




2022



2021



2020



2019



0 (unhealthy)

100 (healthy)



## **Vegetation Index (NDVI)**



Franklin, MO • Township: Boeuf Locations: 07-45N-3W, 12-45N-4W

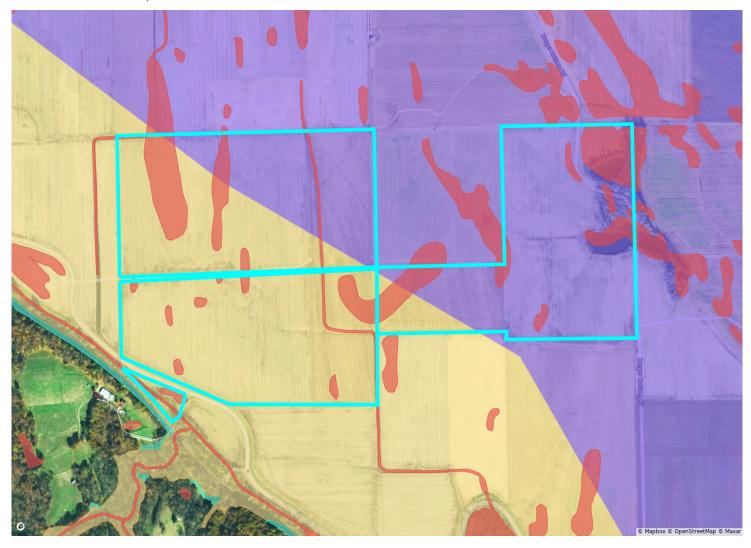
Year	2024	2023	2022	2021	2020	2019
Standard Deviation	5	6	6	6	7	8
Mean	89	85	88	85	85	82
Min	31	34	32	34	21	21
Max	96	95	95	100	94	93



## Flood (FEMA Report)

PEDPLES LAND COMPANY LLC

Franklin, MO • Township: Boeuf Locations: 07-45N-3W, 12-45N-4W



Flo	od Hazard Zone	% of Selection	Acres
	100 Year Flood Zone (1% annual chance of flooding)	52.4%	125.5
	Regulatory Floodway	47.6%	113.9
	500 Year Flood Zone (0.2% annual chance of flooding)	0.0%	0.0
$\bigcirc$	No Flood Hazard Zone	0.0%	0.0
We	tlands	% of Selection	Acres
	Assorted Wetlands	13.1%	31.3



#### **FSA Overview**



Franklin, MO • Township: Boeuf Locations: 07-45N-3W, 12-45N-4W



CLU	Acres	CLU	Acres	CLU	Acres
1	71.13	4	22.84	7	8.23
2	55.79	5	19.88	8	1.28
3	37.81	6	17.09	9	1.12



#### **FSA Overview**



Franklin, MO • Township: Boeuf Locations: 07-45N-3W, 12-45N-4W

CLU		Acres
10		1.05
11	I	1.03



### **Historical Imagery**



Franklin, MO • Township: Boeuf Locations: 07-45N-3W, 12-45N-4W

239.34 acres, 4 selections

#### 2022



2020



2018



2016



2014



2012



