

# **Scheer Family Farm Trust Lower End**

Franklin County Missouri 558 Acres



### **Peoples Land Company**

113 East Highway 151 Leonard, MO 63451 660-651-6501

#### Comments

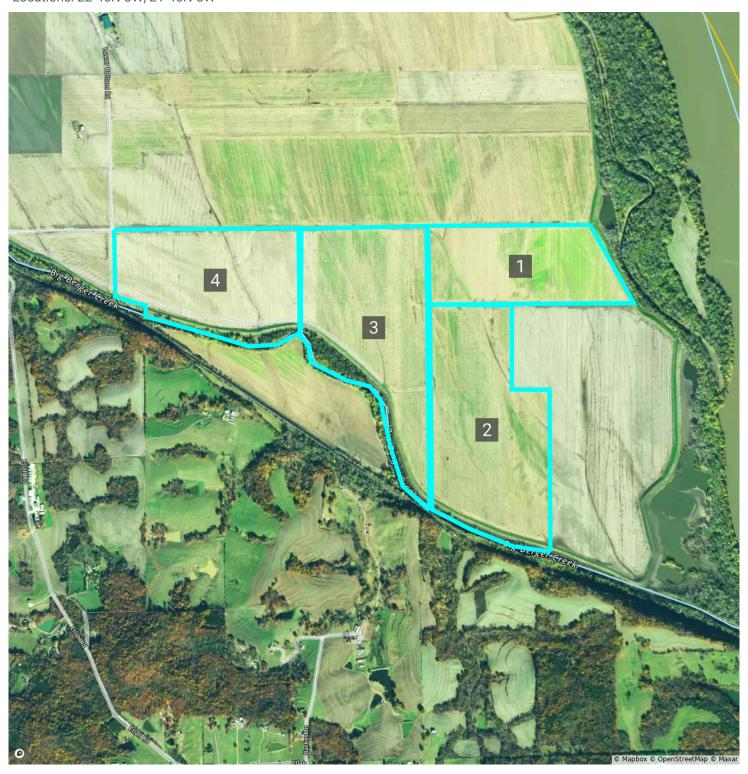
Thank you for your interest in the Scheer Family Farm Trust. If you have any questions, please feel free to reach out to me directly at 660-676-1479.

-Scott Gander

#### Overview

Franklin, MO • Township: Boeuf Locations: 22-45N-3W, 21-45N-3W

558.14 acres, 4 selections





### Overview 558.14 acres, 4 selections

Franklin, MO • Township: Boeuf • Location: 22-45N-3W Type: Custom Boundary



**Acres** 99.36

Lat. Long. 38.6384, -91.2431

Franklin, MO • Township: Boeuf • Location: 22-45N-3W



**Acres** 166.67

Lat. Long. 38.6295, -91.2449



Type: Custom Boundary

## Overview 558.14 acres, 4 selections

Franklin, MO • Township: Boeuf • Location: 22-45N-3W Type: Custom Boundary



Acres Lat. Long. 162.84 38.6333, -91.2517

Franklin, MO • Township: Boeuf • Location: 21-45N-3W Type: Custom Boundary



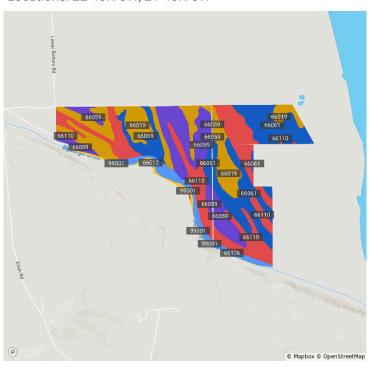
Acres Lat. Long. 129.28 38.6384, -91.2621

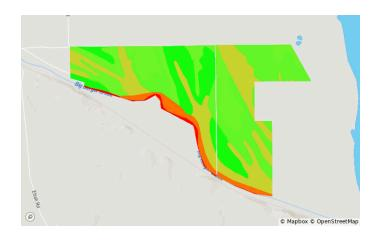


### Soils

Franklin, MO • Township: Boeuf Locations: 22-45N-3W, 21-45N-3W

558.14 acres, 4 selections





0 100

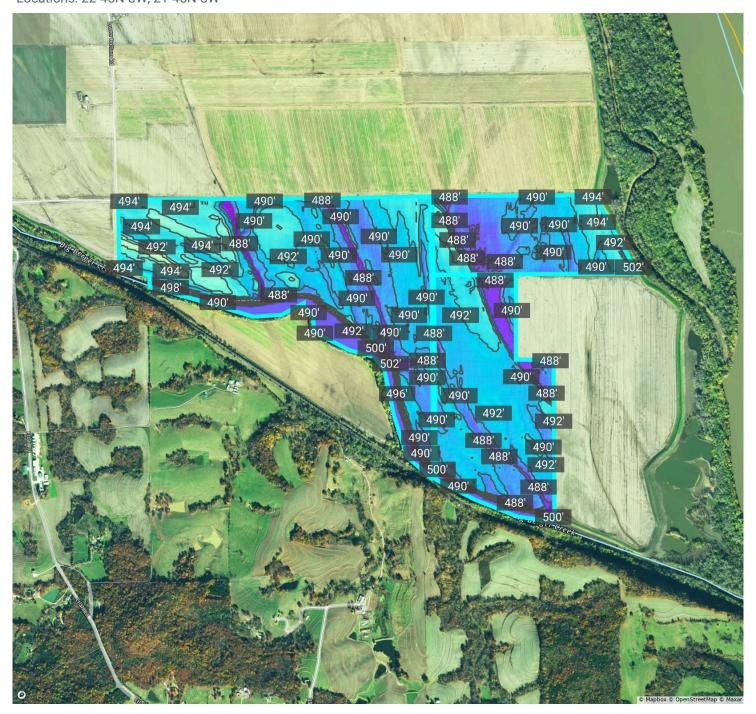


	Code	Soil Description	Acres		Non-IRR Class	IRR Class	NCCPI
•	66110	SansDessein silty clay, 0 to 2 percent slopes, occasionally flooded	154.4	27.7%	3w	-	45.8
•	66061	Peers-Lowmo-SansDessein complex, 0 to 2 percent slopes, occasionally flooded	141.8	25.5%	3w	_	65.7
•	66019	Lowmo silt loam, 0 to 2 percent slopes, occasionally flooded	125.2	22.5%	2w	_	63.8
•	66059	Peers silty clay loam, 0 to 2 percent slopes, occasionally flooded	97.8	17.6%	2w	_	76.4
•	66126	Haynie-Treloar-Blake complex, 0 to 2 percent slopes, frequently flooded	31.4	5.6%	5w	-	20.0
•	99001	Water	6.0	1.1%	_	-	0.0
•	66012	Blake silt loam, 0 to 2 percent slopes, frequently flooded	0.2	0.0%	5w	_	18.5



#### Elevation

Franklin, MO • Township: Boeuf Locations: 22-45N-3W, 21-45N-3W 558.14 acres, 4 selections



486.4 ft 505.7 ft

Source: USGS 3 Meter Dem Interval: 2.0 ft Range: 19.3 ft Min: 486.4 Max: 505.7



## **Crop History**

Franklin, MO • Township: Boeuf Locations: 22-45N-3W, 21-45N-3W

558.14 acres, 4 selections

#### 2023



2022



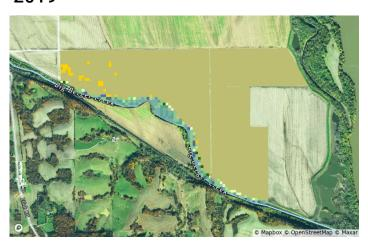
2021



2020



2019



2018





### **Crop History**

Franklin, MO • Township: Boeuf Locations: 22-45N-3W, 21-45N-3W

All Selections			0	0	0	0	O
	Crop	2023	2022	2021	2020	2019	2018
	Corn	72.6%	39.6%	61.2%	60.7%	1.2%	67.9%
	Soybeans	19.1%	52.7%	31.3%	16.6%	0.2%	23.7%
	Fallow/Idle Cropland	0.0%	0.0%	0.0%	0.2%	90.6%	0.0%
	Dbl Crop WinWht/Soybeans	0.2%	0.0%	0.0%	14.5%	0.0%	0.0%
	Deciduous Forest	2.0%	1.8%	1.5%	1.6%	2.2%	4.4%
	Woody Wetlands	2.0%	2.0%	2.5%	2.0%	2.3%	0.8%
	Grassland/Pasture	2.9%	2.4%	2.4%	0.9%	0.6%	2.4%
	Other	1.2%	1.6%	1.0%	3.4%	2.8%	0.8%



### **Vegetation Index (NDVI)**

Franklin, MO • Township: Boeuf Locations: 22-45N-3W, 21-45N-3W 558.14 acres, 4 selections

#### 2024



2023



2022



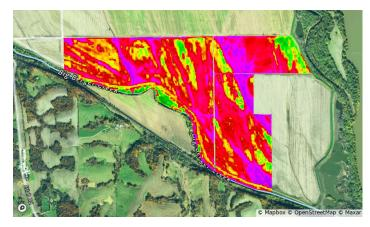
2021



2020



2019



0 (unhealthy)

100 (healthy)



## **Vegetation Index (NDVI)**

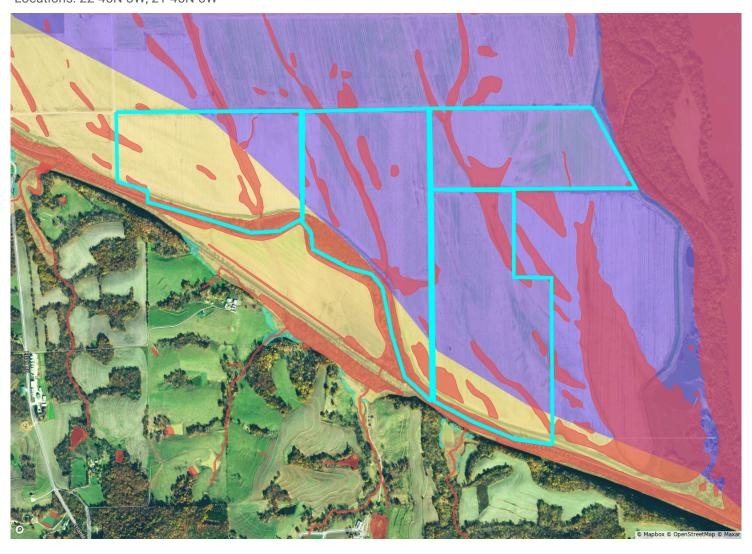
Franklin, MO • Township: Boeuf Locations: 22-45N-3W, 21-45N-3W

Year	2024	2023	2022	2021	2020	2019
Standard Deviation	5	5	4	5	5	13
Mean	88	86	91	86	88	59
Min	45	48	54	40	19	13
Max	95	95	95	94	94	90



## Flood (FEMA Report)

Franklin, MO • Township: Boeuf Locations: 22-45N-3W, 21-45N-3W



Flo	lood Hazard Zone		Acres
	Regulatory Floodway	70.9%	394.6
	100 Year Flood Zone (1% annual chance of flooding)	29.1%	162.1
	500 Year Flood Zone (0.2% annual chance of flooding)	0.0%	0.0
$\bigcirc$	No Flood Hazard Zone	0.0%	0.0
We	tlands	% of Selection	Acres
	Assorted Wetlands	17.3%	96.3



#### **FSA Overview**

Franklin, MO • Township: Boeuf Locations: 22-45N-3W, 21-45N-3W



CL	U	Acres	CLU	Acres
1	J	250.06	4	37.74
2		156.25	5 .	4.48
3		104.02		



## **Historical Imagery**

Franklin, MO • Township: Boeuf Locations: 22-45N-3W, 21-45N-3W

558.14 acres, 4 selections

#### 2022



2020



2018



2016



2014



2012



