

Valley Real Estate

Agricultural ileal Estate Services

Porterville Walnuts



Valley Real Estate Website Valley RE.net

This ranch is in the well developed farming area of Porterville California. Climate, location, water and soils come together to make this property a good fit for growing many crops. Water for the property is provided by Lower Tule Irrigation District and one onsite well.

Directions: North Side Ave 128, 1/4 mile west of Road 184

Acreage: 67.97 +/- acres

APN: 300-120-050

Soils: Colpien Loam, Yettem Sandy Loam, Tujunga Loamy Sand

as per USDA soil maps

Crops: Tulare Walnuts planted 2014

Water/Irrigation: Lower Tule I.D.

One Ag well with 40 H.P. pump

Micro-sprinklers Lower Tule GSA

Zoning: AE-40

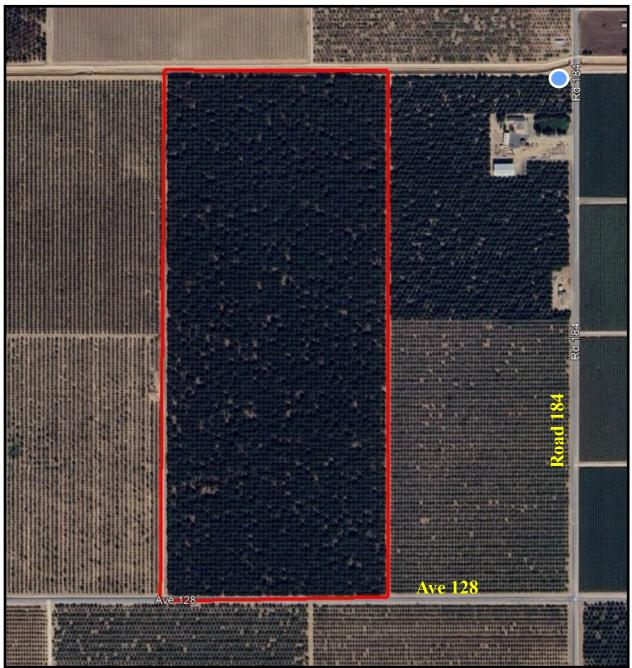
Price: \$1,350,000

Above information has been obtained from sources deemed reliable but not guaranteed, including but not limited to: Water Availability and ingress/egress to the subject property. California's Sustainable Groundwater Management Act (SGMA), requires Governments and Water Agencies to halt overdraft and bring groundwater basins into balanced levels of pumping/recharge within 20 years of implementation of Groundwater Sustainability Plans (GSP's). SGMA practices may affect this property.

Tom McGuigan • 559-907-0023 • mcguigantom@sbcglobal.net • DRE# 01272021 Curtis Brunson • 559-786-1399 • Valleylandman@gmail.com • DRE# 01215115



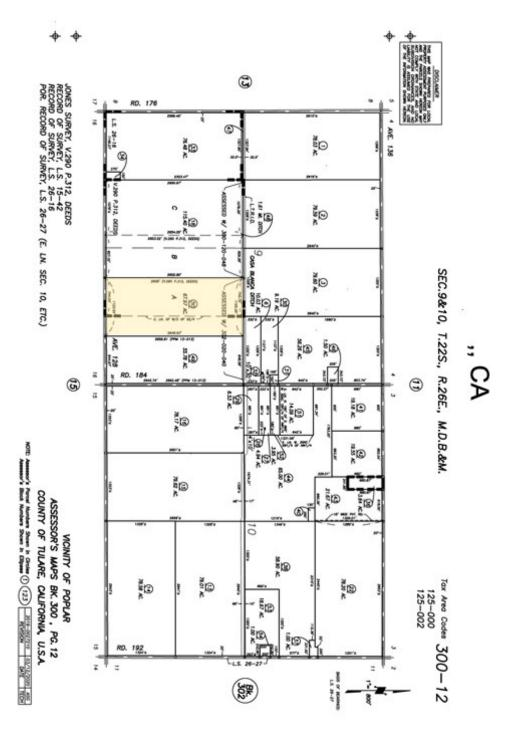
Property Overhead



Well -

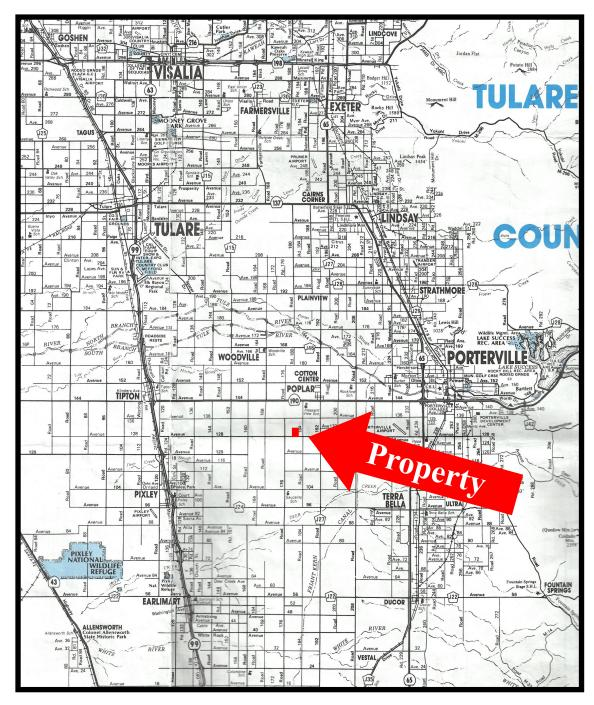


Parcel Map





Location of Property





Property Pictures











