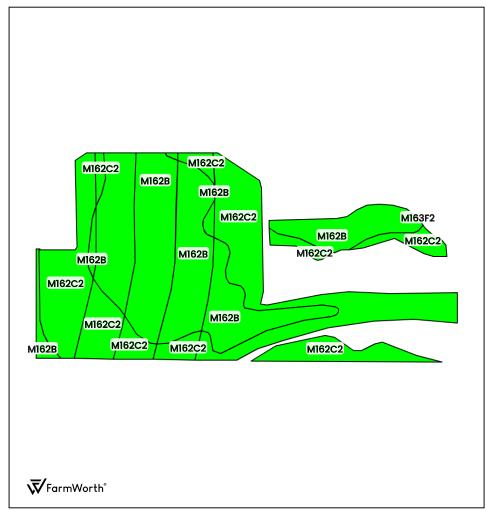
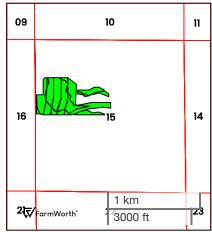


ANNA FREEMAN FARM (77.00 AC TOTAL, 49.65 AC TILLABLE)

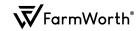
TILLABLE SOILS





County: Warren County, IA
Location: 15-77N-22W
Township: Richland
Acres: 49.65

Date: 03/05/2025



Field borders obtained from Farm Service Agency as of 2008

FarmWorth, LLC makes no representations or warranties, express or implied, as to the accuracy of any information, data, numerical values, boundaries, or any other information generated through the use of FarmWorth.com. User is solely responsible for independently investigating and determining all information provided through FarmWorth.com prior to use and waives any and all claims against FarmWorth, LLC for any inaccuracies or inconsistencies in the information and/or data.

Code	Description	Acres	% of field	IA CSR2	Overall NCCPI	Soil Class (Irr)	Soil Class (Non- Irr)	Drainage Class
M162B	Downs silt loam, till plain, 2 to 5 percent slopes	24.97	50.30 %	90	91	-	2	Well drained
M162C2	Downs silt loam, till plain, 5 to 9 percent slopes, eroded	24.68	49.70 %	82	84	-	3	Well drained
M163F2	Fayette silt loam, till plain, 18 to 25 percent slopes, eroded	0.00	0.00 %	18	59	-	6	Well drained
Average:					87.5			

IA has updated the CSR values for each county to CSR2. Soils data provided by USDA and NRCS.