

## LAND FOR SALE

## **Langenberg Farm**



**319.382.3343** | 1621 E. Washington St., Ste. 5 Washington, IA 52353 | **www.Hertz.ag** 

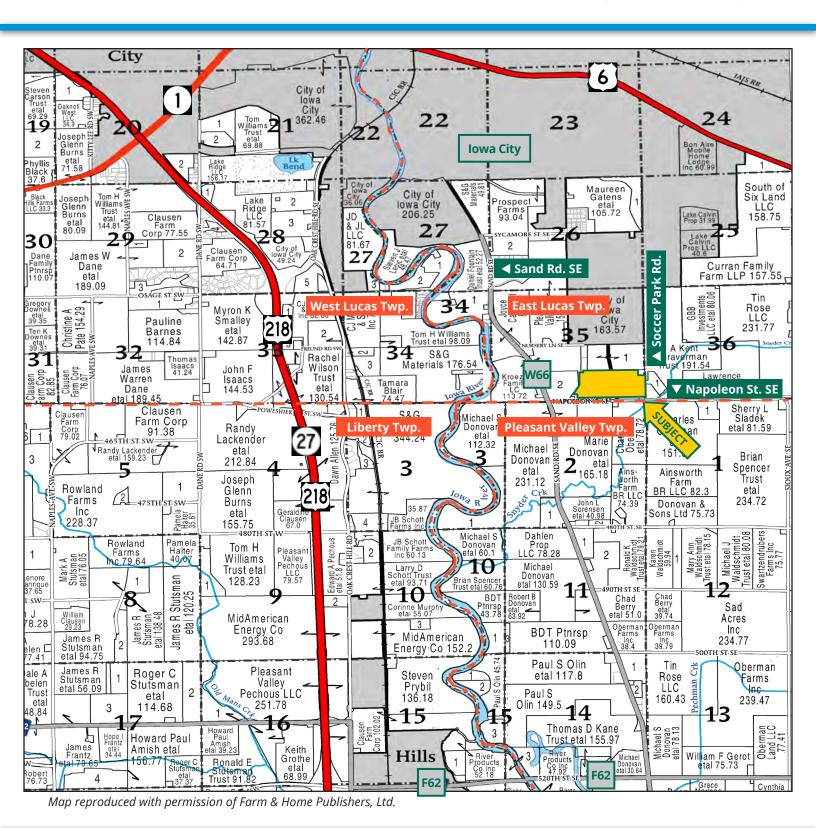
**RACHELLE HELLER, ALC** Licensed Salesperson in IA & MO 319.800.9316 RachelleH@Hertz.ag

72.92 Acres, m/l Johnson County, IA



## **PLAT MAP**

East Lucas Township, Johnson County, IA

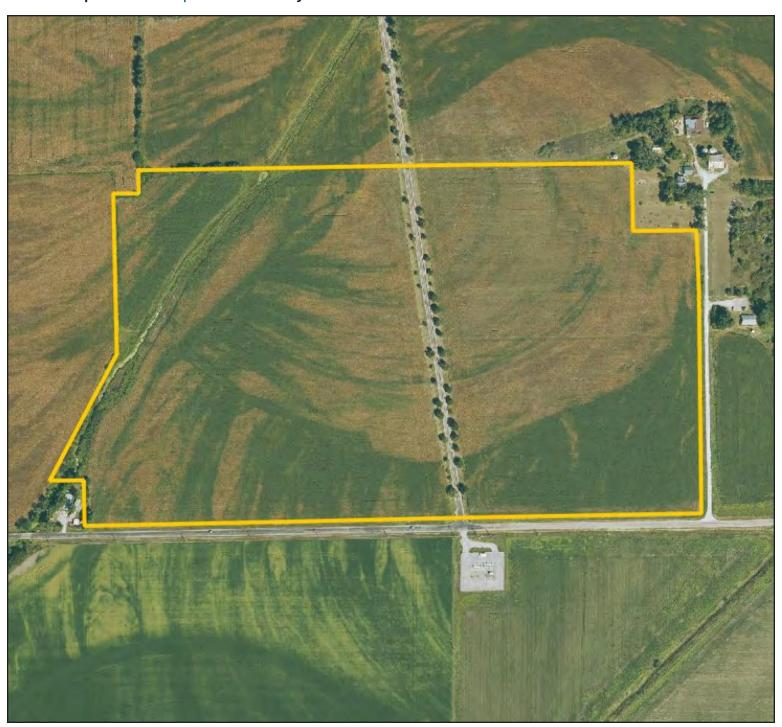




## **AERIAL PHOTO**

72.92 Acres, m/l, Johnson County, IA

FSA/Eff. Crop Acres: 69.83 | Soil Productivity: 68.30 CSR2






## **SOIL MAP**

#### 69.83 FSA/Eff. Crop Acres





State: Iowa
County: Johnson
Location: 35-79N-6W
Township: East Lucas

Acres: 69.83 Date: 1/20/2025







Area S	Symbol: IA103, Soil Area Version: 27						
Code	Soil Description	Acres	Percent of field	CSR2 Legend	Non-Irr Class *c	Irr Class *c	CSR2**
826	Rowley silt loam, 0 to 2 percent slopes	14.07	20.1%		lw		76
8041	Sparta loamy sand, terrace, 0 to 2 percent slopes, rarely flooded	12.59	18.0%		IVs	lle	48
688	Koszta silt loam, 0 to 2 percent slopes	9.78	14.0%		lw		90
135	Coland clay loam, 0 to 2 percent slopes, occasionally flooded	8.63	12.4%		llw		65
226	Lawler loam, 32 to 40 inches to sand and gravel, 0 to 2 percent slopes	7.14	10.2%		lls		60
88	Nevin silty clay loam, 0 to 2 percent slopes	5.61	8.0%		lw		95
174B	Bolan loam, 2 to 5 percent slopes	4.38	6.3%		lle		65
350B	Waukegan silt loam, 1 to 5 percent slopes	3.91	5.6%		lle		55
727	Udolpho loam, 0 to 2 percent slopes	2.22	3.2%		llw		45
1152	Marshan clay loam, 0 to 2 percent slopes, rarely flooded	0.76	1.1%		llw		54
178	Waukee loam, 0 to 2 percent slopes	0.74	1.1%		lls		69
	Weighted Average					*_	68.3

**319.382.3343** | 1621 E. Washington St., Ste. 5 | Washington, IA 52353 | www.Hertz.ag

\*\*IA has updated the CSR values for each county to CSR2.



## **PROPERTY INFORMATION**

72.92 Acres, m/l, Johnson County, IA

#### Location

From Iowa City: Go 2.1 miles south on S Gilbert St., continuing on Sand Rd. SE / W66 for 1.6 miles, and then east on Napoleon St. SE for ½ mile. Property is located on the north side of the road.

#### **Simple Legal**

A portion of the SE¼ of Section 35, Township 79 North, Range 6 West of the 5th P.M., Johnson Co., IA. *Final abstract/ title documents to govern legal description.* 

## Price & Terms PRICE REDUCED!

- \$882,136\$838,580
- \$<del>12,097.31/acre</del> \$11,500/acre
- 10% down upon acceptance of offer, balance due in cash at closing

#### **Possession**

As negotiated.

#### **Real Estate Tax**

Taxes Payable 2024 - 2025: \$2,222.00 Gross Acres: 72.92 Net Taxable Acres: 71.14 Tax per Net Taxable Acre: \$31.23

#### **Lease Status**

Leased for the 2025 crop year.

#### **FSA Data**

Farm Number 6530, Tract 7274 FSA/Eff. Crop Acres: 69.83 Corn Base Acres: 31.38 Corn PLC Yield: 166 Bu. Bean Base Acres: 35.70 Bean PLC Yield: 48 Bu.

#### **NRCS Classification**

NHEL: Non-Highly Erodible Land.

#### **Soil Types/Productivity**

Primary soils are Rowley, Sparta, Koszla, and Coland. CSR2 on the FSA/Eff. crop acres is 68.30. See soil map for detail.

#### **Mineral Rights**

All mineral rights owned by the Seller, if any, will be transferred to the Buyer(s).

#### Yield History (Bu./Ac.)

Contact agent for yield history.

#### **Land Description**

Nearly level to gently sloping.

#### **Drainage**

Natural with some tile. No tile maps available.

#### **Water & Well Information**

None.

#### **Flood Plain**

A portion of the farm is located in a flood plain. Contact agent for details.

#### **Comments**

A highly tillable Johnson County farm. This property would make a great add-on farm or investment.



The information gathered for this brochure is from sources deemed reliable, but cannot be guaranteed by Hertz Real Estate Services or its staff. All acres are considered more or less, unless otherwise stated. All property boundaries are approximate. Soil productivity ratings are based on the information currently available in the USDA/NRCS soil survey database. Those numbers are subject to change on an annual basis.



## **PROPERTY PHOTOS**

72.92 Acres, m/l, Johnson County, IA

### Looking West



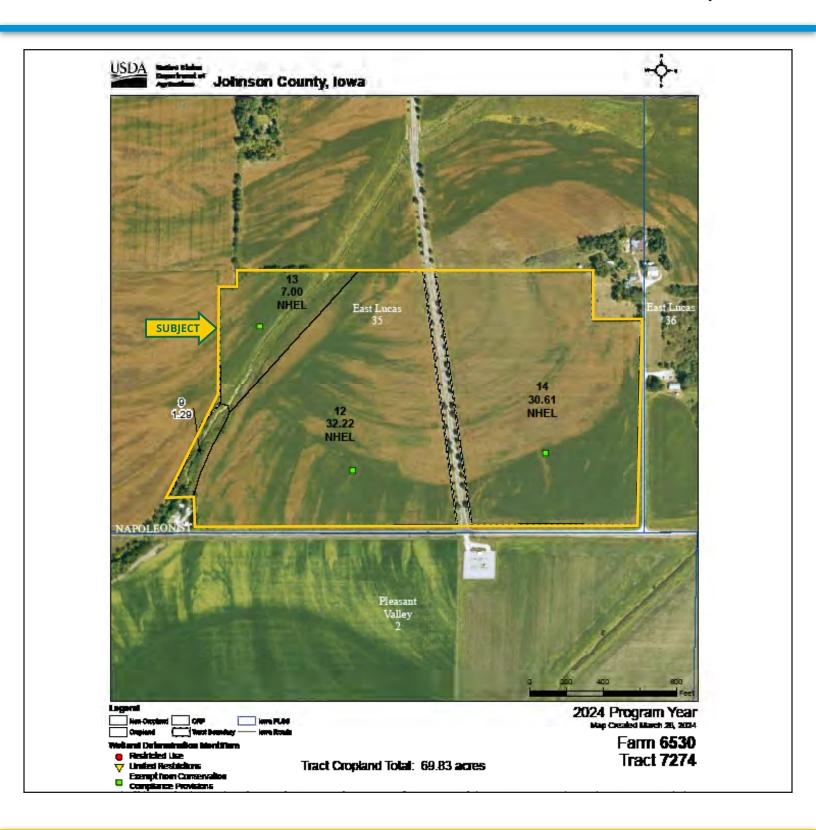
#### **Looking Southeast**





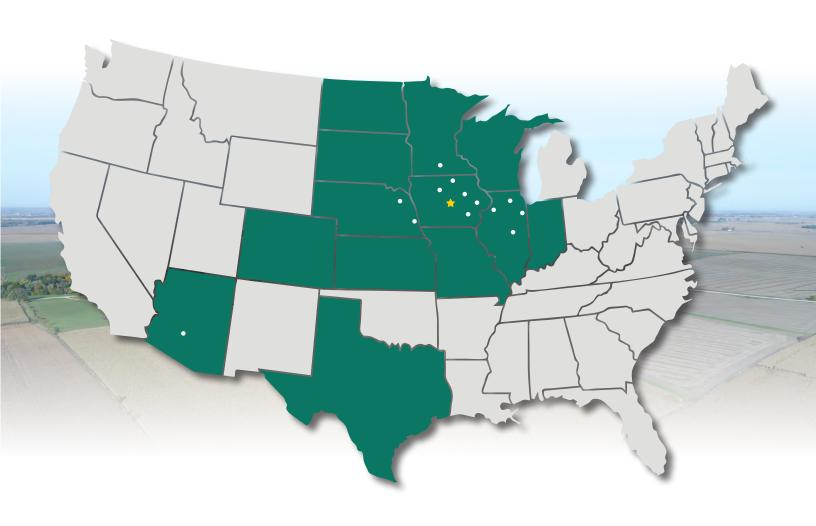
## **FSA MAP**

69.83 FSA/Eff. Crop Acres





# MAKE THE MOST OF YOUR FARMLAND INVESTMENT



Real Estate Sales and Auctions
Professional Buyer Representation
Certified Farm Appraisals
Professional Farm Management